

REPORT

TO

CATYLIS PROPERTIES PTY LTD

ON

STAGE 1 DESKTOP ENVIRONMENTAL SITE ASSESSMENT

FOR

PROPOSED MIXED-USE DEVELOPMENT

AT

171-189 PARRAMATTA ROAD, GRANVILLE, NSW 2142

18 September 2014 Ref: E27710KGrpt





Document Distribution Record			
Report Reference	Distribution	Report Date	
E27710KGrpt	One e-copy	18 Sept 2014	

Report prepared by:

Para Bokalawela

Senior Environmental Engineer

Report reviewed by:

Adrian Kingswell

Principal Environmental Scientist

© Document Copyright of Environmental Investigation Services (EIS)

This Report (which includes all attachments and annexures) has been prepared by EIS for the Client, and is intended for the use only by that Client.

This Report has been prepared pursuant to a contract between EIS and the Client and is therefore subject to:

- a) EIS proposal in respect of the work covered by the Report;
- b) The limitations defined in the client's brief to EIS; and
- c) The terms of contract between EIS and the Client, including terms limiting the liability of EIS.

If the Client, or any person, provides a copy of this Report to any third party, such third party must not rely on this Report, except with the express written consent of EIS which, if given, will be deemed to be upon the same terms, conditions, restrictions and limitations as apply by virtue of (a), (b), and (c) above.

Any third party who seeks to rely on this Report without the express written consent of EIS does so entirely at their own risk and to the fullest extent permitted by law, EIS accepts no liability whatsoever, in respect of any loss or damage suffered by any such third party.



TABLE OF CONTENTS

1	INTRO	DUCTION	1
	1.1	Proposed Development Details	1
	1.2	Objectives	1
	1.3	Scope of Work	1
2	SITE IN	NFORMATION	3
	2.1	Site Identification	3
	2.2	Site Location and Regional Setting	
	2.3	Topography	3
	2.4	Site Inspection	3
	2.5	Surrounding Land Use	4
	2.6	Underground Services	4
	2.7	Regional Geology	4
	2.8	Acid Sulfate Soil (ASS) Risk	5
	2.9	Hydrogeology	5
	2.10	Receiving Water Bodies	6
3	SITE H	IISTORY INFORMATION	7
	3.1	Review of Historical Aerial Photographs	7
	3.2	Review of Land Title Records	8
	3.3	Review of Parramatta Council Information	8
	3.4	WorkCover Records	9
	3.5	NSW EPA Records	9
	3.6	Summary of Site History Information	9
4	PRELIN	MINARY CONCEPTUAL SITE MODEL (PCSM)	10
5	CONC	LUSION	11
	5.1	Potential for Site Contamination	11
	5.2	Recommendations	11
6	LIMITA	ATIONS	12
List o	of In-Text	t Tables	
Impo	rtant Info	ormation About The Site Assessment Report	

REPORT FIGURES:

Figure 1: Site Location Plan Figure 1: Site Features Plan

APPENDICES:

Appendix A: Site Information

Appendix B: Site History Information



ABBREVIATIONS

Asbestos Containing Material	ACIVI
Area of Environmental Concern	AEC
Australian Height Datum	AHD
Acid Sulfate Soil	ASS
Above Ground Storage Tank	AST
Below Ground Level	BGL
Bureau of Meteorology	вом
Benzene, Toluene, Ethylbenzene, Xylene, Naphthalene	BTEXN
Cation Exchange Capacity	CEC
Contaminated Land Management	CLM
Conceptual Site Model	CSM
Environmental Protection Agency	EPA
Environmental Site Assessment	ESA
International Organisation of Standardisation	ISO
Light Non-Aqueous Phase Liquid	LNAPL
Local Government Authority	LGA
Map Grid of Australia	MGA
National Association of Testing Authorities	NATA
National Environmental Protection Measure	NEPM
Organochlorine Pesticides	OCP
Organophosphate Pesticides	OPP
Polycyclic Aromatic Hydrocarbons	РАН
Potential Contaminants of Concern	PCC
Remediation Action Plan	RAP
Sampling, Analysis and Quality Plan	SAQP
Site Audit Statement	SAS
Site Audit Report	SAR
Semi-Volatile Organic Compounds	sVOC
Standard Water Level	SWL
Total Recoverable Hydrocarbons	TRH
United States Environmental Protection Agency	USEPA
Underground Storage Tank	UST
Volatile Organic Compounds	voc
Volatile Organic Chlorinated Compound	vocc
Workplace, Health and Safety	WHS



1 INTRODUCTION

Catylis Properties Pty Ltd ('the client') commissioned Environmental Investigation Services (EIS)¹ to undertake a Stage 1 Environmental Site Assessment (Stage 1 ESA) for the proposed mixed-use development at 171-189 Parramatta Road, Granville.

The site location is shown on Figure 1 and the Stage 1 ESA was confined to the site boundaries as shown on Figure 2. The proposed development area is referred to as 'the site' in this report. The site is identified as:

- Lot 1 in DP61514;
- Lot 1 in DP504298;
- Lot 2 in DP89526;
- Lot 1 in DP79102;
- Lot 1 in DP79624;
- Lot 1 in DP89526;
- Lot 1 in DP81084;
- Lot A in DP160406; and
- Lot 58 in DP869379.

1.1 Proposed Development Details

EIS understand that the proposed development includes demolition of all existing structures and construction of mixed-use (commercial and residential) apartments. Details of the proposed development were not available to EIS at the time of the preparation of this report.

1.2 Objectives

The report objectives are:

- Identify the areas of environmental concern (AEC);
- Prepare a preliminary conceptual site model (PCSM);
- Establish whether an intrusive (Stage 2 ESA) investigation is required; and
- Comment on the suitability of the site for the proposed landuse.

1.3 Scope of Work

The Stage 1 ESA was undertaken generally in accordance with an EIS proposal (Ref: EP7852K) of 13 December 2014.

¹ Environmental consulting division of Jeffery & Katauskas Pty Ltd (J&K)



The scope of work included the following:

- Review of site information including background and site history information;
- A site inspection to identify Areas of Environmental Concern (AEC);
- Prepare a Preliminary Conceptual Site Model (PCSM);
- Prepare a report presenting the results of the assessment.

The report was prepared with reference to regulations/guidelines outlined in the table below. Individual guidelines are also referenced within the text of the report.

Table 1-1: Guidelines

Table 1-1: Guidelines
Guidelines/Regulations/Documents
Contaminated Land Management Amendment Act (2008 ²)
State Environmental Planning Policy No.55 – Remediation of Land (1998 ³)
Guidelines for Consultants Reporting on Contaminated Sites (20114)
Guidelines for the NSW Site Auditor Scheme, 2nd Edition (2006 ⁵)
National Environmental Protection (Assessment of Site Contamination) Amendment Measure (2013 ⁶)

² NSW Government Legislation, (2008), *Contaminated Land Management Amendment Act.* (referred to as CLM Amendment Act 2008)

³ NSW Government, (1998), *State Environmental Planning Policy No. 55 – Remediation of Land.* (referred to as SEPP55)

⁴ NSW Office of Environment and Heritage (OEH), (2011), *Guidelines for Consultants Reporting on Contaminated Sites.* (referred to as Reporting Guidelines 2011)

⁵ NSW DEC, (2006), *Guidelines for the NSW Site Auditor Scheme*, 2nd ed. (referred to as Site Auditor Guidelines 2006)

⁶ National Environment Protection Council (NEPC), (2013), *National Environmental Protection (Assessment of Site Contamination) Amendment Measure 2013 (No.1).* (referred to as NEPM 2013)



2 SITE INFORMATION

2.1 Site Identification

Table 2-1: Site Identification

Current Site Owner:	Beraci Pty Ltd		
Site Address:	171-189 Parramatta Road, Granville		
Lot & Deposited Plan:	 Lot 1 in DP615141; Lot 1 in DP504298; Lot 2 in DP89526; Lot 1 in DP 79102; Lot 1 in DP79624; Lot 1 in DP89526; Lot 1 in DP81084; Lot A in DP160406; and Lot 58 in DP863379 		
Current Land Use:	Commercial (except the Lot A in DP160406 which is residential)		
Proposed Land Use:	Mixed use (Commercial & Residential)		
Local Government Authority (LGA):	Parramatta City Council		
Current Zoning:	Zone B6 (Enterprise Corridor) and		
	Zone R3 (Medium Density Residential)		
Site Area(m²) (approx.):	8,350		
RL (AHD in m) (approx.):	11		
Geographical Location (MGA)	N: 33° 49′ 43		
(approx.):	E: 151° 00′ 31		
Site Location Plan:	Figure 1		
Site Features Plan:	Figure 2		

2.2 Site Location and Regional Setting

The site is located on the northern side of Parramatta Road and southern side of Victoria Street, Granville. The western Rail line that runs through Granville and Parramatta stations is located along the western boundary of the site. The site is located in a predominantly commercial area of Granville.

2.3 Topography

The regional topography is generally flat. The natural site topography may have been altered to accommodate the existing building.

2.4 Site Inspection

A walkover inspection of the site was undertaken by EIS on 12 September 2014. At the time of the field investigation the west section of the site consisted of an open yard for the storage of scaffolding, formwork and builders' equipment. This area also was used for parking of earth moving equipment including trucks and an excavator. A number of abandoned vehicles and pieces of scrap metal were scattered in this area. Stockpiles of



rubble, timber and soil were observed in this section of the site. The surface of this section of the site was covered with gravel and isolated pieces of fibre-cement also were observed on the surface.

The majority of the rest of the site was occupied by a two storey furniture showroom. An asphalt paved car park was located to the east of the furniture showroom. A single storey fibro cottage was located in the north section of the site, facing Victoria Street. A concrete paved car park area was located in the central north section of the site adjacent to the fibro cottage and with access from Victoria Street.

2.5 Surrounding Land Use

The immediate surrounds included the following landuses:

- North Residential properties;
- South Commercial properties beyond the Parramatta Road;
- East Commercial properties; and
- West Western rail corridor.

2.6 Underground Services

The 'Dial Before You Dig' (DBYD) plans were reviewed for the assessment. The Sydney Water plan indicates that a sewer main runs from the middle of the western section of the site to the east. The backfill around the sewer could act as a potential migratory pathway. The approximate location of the sewer is shown in Appendix A. Any other major services which could pose a potential migratory pathway were not identified at the site.

2.7 Regional Geology

A review of the regional geological map of Sydney (1983⁷) indicates that the site is underlain by Ashfield Shale of the Wianamatta Group, which typically consists of black to dark grey shale and laminite.

A geotechnical investigation of a section of the site undertaken by JK Geotechnics in 2004 indicated that the sub-surface conditions generally comprised of shallow fill over high plasticity clay. Shale bedrock was encountered at approximately 7m to 9m below ground level. Groundwater was measured at approximately 5m below ground level.

⁷ Department of Mineral Resources, (1983), 1:100,000 Geological Map of Sydney (Series 9130).



2.8 Acid Sulfate Soil (ASS) Risk

A review of the ASS risk maps prepared by Department of Land and Water Conservation (1997⁸) and Parramatta Local Environmental Plan indicates that the site is located in an area classed as 'disturbed terrain' or having 'low risk'.

2.9 Salinity

The site is located within the area of Western Sydney included in the Salinity Potential Map 2002. Based upon interpretation from the geological formations and soil groups presented on the map, the site is located in a region of moderate salinity potential.

The moderate classification is attributed to scattered areas of scalding and indicator vegetation, in areas where concentrations have not been mapped. Saline areas may occur in this zone, which have not been identified or may occur if risk factors change adversely.

2.10 Hydrogeology

A review of groundwater bore records available on the NSW Office of Water⁹ (NOW) online database was undertaken on 16 September 2014. The search was limited to registered bores located within a radius of approximately 1km of the site.

The search indicated approximately 15 registered bores within the search area. Copies of the records are attached in the appendices. A brief summary of relevant information is presented below:

Table 2-2: Summary of Groundwater Bores

Reference	Distance from	Direction	Final	Standing	Registered
	Site (m/Km)	from Site	Depth	Water Level	Purpose
	(approx.)		(m)	(SWL) (m)	
GW110396	450	West	7	Unknown	Monitoring
GW110397	460	West	5	Unknown	Monitoring
GW110398	500	West	6	Unknown	Monitoring
GW110399	450	West	5.3	Unknown	Monitoring
GW110400	475	West	5.4	Unknown	Monitoring
GW110401	490	West	7	Unknown	Monitoring
GW110402	500	West	8	Unknown	Monitoring
GW110403	480	West	9	Unknown	Monitoring
GW110404	500	West	9	Unknown	Monitoring
GW111322	300	Southeast	3.6	Unknown	Monitoring
GW111323	300	Southeast	4.1	Unknown	Monitoring
GW111324	300	Southeast	8.1	Unknown	Monitoring
GW114345	800	South	6	Unknown	Monitoring

⁸ Department of Land and Water Conservation, (1997), 1:25,000 Acid Sulfate Soil Risk Map (Series 9130N3, Ed 2).

⁹ http://www.waterinfo.nsw.gov.au/gw/



Reference	Distance from Site (m/Km) (approx.)	Direction from Site	Final Depth (m)	Standing Water Level (SWL) (m)	Registered Purpose
GW114346	800	South	6	Unknown	Monitoring
GW114347	800	South	5.9	Unknown	Monitoring
GW114348	800	South	6.8	Unknown	Monitoring

A review of the regional geology and groundwater bore information indicates that the subsurface condition at the site is expected to consist of residual soils overlying relatively shallow shale bedrock. Groundwater in shale formations is often quite saline and yields are typically very low. The occurrence of groundwater that could be utilised as a resource for beneficial use is considered to be relatively low under such conditions.

2.11 Receiving Water Bodies

Surface water bodies were not identified in the immediate vicinity of the site. The closest surface water body is Duck River located approximately 1.2km to the south-east of the site. This water body could be a potential receptor.



3 <u>SITE HISTORY INFORMATION</u>

3.1 Review of Historical Aerial Photographs

Historical aerial photographs available at the NSW Department of Lands were reviewed for the assessment. A summary of the relevant information is presented in the following table:

Table 3-1: Summary of Historical Aerial Photos

Year	Details
1928	The photograph was of poor quality, however the west section of the site appeared to be unpaved and vacant. Residences were located in the north-east and central south sections of the site whilst the east most section of the site appeared to be vacant. Surrounding land uses were generally residential.
1943 (SIX Maps)	The site appeared to be located in a mixed commercial industrial area. The west section of the site (adjacent to the railway) appeared to be vacant. What appeared to be a storage yard (and associated buildings) was located to the east of this area. The area of the site currently occupied by the furniture showroom was predominantly vacant with some commercial type properties located to the east of the storage yard. A building similar to the current fibro cottage located in the north section of the site was visible in the north section of the site. The properties to the north of the site (facing Victoria Street) appeared to be residential.
1951	The site appeared to be located within an area of mixed commercial/industrial and residential land use to the north of Parramatta Road and to the east of the railway. The north-west section of the site appeared to be a fenced builders/manufacturers storage yard. A large factory/warehouse building occupied the south-west section of the site. Five houses with associated yard/garden areas and one vacant lot were located in the south-east and south central sections of the site. Residences were located to the north of Victoria Street, to the east of the site and to the south of Parramatta Road.
1961	The factory building at the south-west section of the site appeared similar to the 1951 photograph. A warehouse/factory building had been constructed at the north-west section of the site and the surrounding sections had been paved, possibly as a carpark or loading area. The north-east section of the site appeared similar to the 1951 photograph. The residences in the south-central section of the site facing Parramatta Road had been demolished and a warehouse constructed in the east section of the site. An unpaved yard was located between the two warehouses facing Parramatta Road. One residence was located at the east most extent of the site. Land uses to the north and east of the site appeared similar to the 1951 photograph. Several houses to the south of Parramatta Road had been demolished and the site appeared to be a builders yard.
1970	The two warehouses facing Parramatta Road at the south-east and south-west of the site appeared similar to the 1961 photograph. A multistorey commercial building appeared to have been constructed between the two warehouses in the central south section of the site. The front of the building line was consistent with the building currently occupying this section of the site. The east most section of the site appeared to be the asphalt paved car park area. An additional commercial/industrial building had been constructed at the west most section of the site adjacent to the railway and to the north-west of the warehouse/factory building. The north-east section of the site appeared similar to the 1961 photograph. The site to the south of Parramatta Road appeared to have been redeveloped as a vehicle sales yard or similar operation. Land uses to the north of Victoria Street and to the east of the site appeared to be residential.



Year	Details
1986	The two factory/warehouse buildings at the north-west of the site had been demolished and the site appeared to be a vacant yard surfaced with asphalt or gravel. The remainder of the site buildings appeared similar to the 1970 photograph. The residence with the paved rear yard appeared to be used as part of the two storey commercial building to the south facing Parramatta Road. The surrounding land uses appeared similar to the 1970 photograph.
1994	The large warehouse in the south-west section of the site had been demolished and the site appeared to be vacant apart from one concrete slab adjacent to the Parramatta Road site boundary. The remaining buildings at the south-central and south-east sections of the site appeared similar to the 1986 photograph. The residence to the north of the commercial building had been demolished and the area appeared to be a concrete paved car park area. A commercial building had been constructed to the south-east of the site facing Parramatta Road.
2002	Scattered stockpiled materials were apparent in the north-west section of the site. Apart from this area the site and surrounding land uses appeared similar to the 1994 photograph.
2011 (SIX Maps)	The site and the surrounding areas appeared similar to the 2002 photograph.

3.2 Review of Land Title Records

Land title records were reviewed for the assessment. Copies of the title records are attached in the appendices.

The land title records did not identify any particular land uses which could have resulted in significant contamination. The professions of the individuals listed on the title records are not considered to be associated with site related activities.

A large section of the site appeared to have been acquired by Beraci Pty Ltd in the late 1990s or early 2000. Beraci Pty Ltd are a construction company and acquisition of the site was most likely undertaken with a view to re-development.

3.3 Review of Parramatta Council Information

3.3.1 Publicly Accessible Information

A search of council records is currently underway. The results will be summarised in a separate letter when received.

3.3.2 Section 149 Planning Certificate

The s149 (2 and 5) planning certificates will be forwarded separately when received.



3.4 WorkCover Records

A review of WorkCover records for the site is currently underway. The results will be summarised in a separate letter when received.

3.5 NSW EPA Records

The NSW EPA records available online were reviewed for the assessment. Copies of relevant documents are attached in the appendices. A summary of the relevant information is provided in the following table:

Table 3-2: Summary of NSW EPA Online Records

Source	Details
CLM Act 1997 ¹⁰	There were no notices for the site under Section 58 of the Act.
NSW EPA List of Contaminated Sites ¹¹	The site is not listed on the NSW EPA register.
POEO Register ¹²	There were no notices for the site on the POEO register.

3.6 Summary of Site History Information

A review of the site history information has indicated the following:

- The aerial photographs indicate that the part of the site may have been used for commercial/industrial since at least 1943. In particular the west section of the site, that is currently used as a storage yard, appears to have been used as a yard since at least 1943;
- The land title data did not suggest any particular land use that may have resulted in contamination of land or groundwater; and
- NSW EPA records did not indicate any notices for the site.

Some search results were still pending (i.e. the Council Records, Section 149 Planning Certificates and WorkCover records) at the time of the preparation of this report. We will forward the findings of the searches to the client when received.

¹⁰ http://www.epa.nsw.gov.au/prclmapp/searchregister.aspx, visited on 16 Sept 2014

¹¹ http://www.epa.nsw.gov.au/clm/publiclist.htm, visited on 16 Sept 2014

¹² http://www.epa.nsw.gov.au/prpoeoapp/, visited on 16 Sept 2014



4 PRELIMINARY CONCEPTUAL SITE MODEL (PCSM)

The Area of Environmental Concern (AEC) identified below are based on a review of the site and site history information outlined previously in this report. The AEC can either be a point source or widespread areas impacted by current or historical activities.

Table 4-1: PCSM

Extent	PCC	Potential Exposure Pathway (and	Potential Receptors
		Medium)	
Fill Material – The site appears to have been	Heavy metals, TRH,	<u>Direct Contact</u> – dermal contact;	Human Receptors (HR) - Site occupants;
historically filled to achieve existing levels. The fill	BTEXN, PAHs, OCPs, OPPs,	ingestion; and inhalation of dust,	visitors; development and maintenance
may have been imported from various sources and	PCB, and asbestos	vapours and fibres.	workers; and off-site occupants.
can contain elevated concentrations of contaminants.			
		Medium - soil, groundwater and vapour.	Environmental Receptors (ER) - Flora and
The fill also can be seen on the surface of some			fauna at the site and immediate surrounds;
sections of the site.			
Hazardous Building Material – The buildings on the	Asbestos, lead and PCBs	<u>Direct Contact</u> – dermal contact;	Human Receptors (HR) - As Above
site have been constructed prior to 1990's.		ingestion; and inhalation of dust and	
n addition the west section of the site appears to		fibres.	Environmental Receptors (ER) - As Above
nave been used as a storage yard since at least 1943.			
Hazardous building materials were used for		Medium - soil and air.	
construction purposes during this period. The material			
can pose a potential contamination source during			
demolition/development.			



5 CONCLUSION

EIS consider that the report objectives outlined in Section 1.2 have been addressed.

5.1 Potential for Site Contamination

Based on the scope of work undertaken, EIS provide the following conclusions:

- EIS consider that the AEC identified at the site (see **Section 4**) pose a potential contamination risk. Based on the limited information, EIS assess the risk to be relatively moderate to high; and
- The potential risk to the site receptors cannot be ruled out without undertaking an intrusive (Stage 2) investigation.

5.2 Recommendations

EIS consider the site can be made suitable for the proposed mixed-use development provided the following additional work is undertaken to better assess the risks:

- Undertake a Stage 2 ESA to meet the sampling density outlined in the NSW EPA Contaminated Sites Sampling Design Guidelines (1995¹³);
- 2. Undertake a waste classification assessment for the off-site disposal of material excavated for the proposed development;
- 3. Undertake an ASS assessment to establish if an ASS management plan (ASSMP) is required for the proposed development; and
- 4. The site is in an area considered to be at moderate risk of salinity. Salinity can potentially effect concrete and steel structures in (and just above) the ground. A screening of soil and groundwater samples for potential salinity issues is recommended.

¹³ NSW EPA, (1995), *Contaminated Sites Sampling Design Guidelines*. (Referred to as EPA Sampling Design Guidelines 1995)



6 <u>LIMITATIONS</u>

Table 6-1: Report Limitations

- EIS accepts no responsibility for any unidentified contamination issues at the site. Any unexpected problems/subsurface features that may be encountered during development works should be inspected by an environmental consultant as soon as possible;
- Previous use of this site may have involved excavation for the foundations of buildings, services, and similar facilities. In addition, unrecorded excavation and burial of material may have occurred on the site. Backfilling of excavations could have been undertaken with potentially contaminated material that may be discovered in discrete, isolated locations across the site during construction work;
- This report has been prepared based on site conditions which existed at the time of the investigation;
 scope of work and limitation outlined in the EIS proposal; and terms of contract between EIS and the client (as applicable);
- The conclusions presented in this report are based on investigation of conditions at specific locations, chosen to be as representative as possible under the given circumstances, visual observations of the site and immediate surrounds and documents reviewed as described in the report;
- The preparation of this report have been undertaken in accordance with accepted practice for environmental consultants, with reference to applicable environmental regulatory authority and industry standards, guidelines and the assessment criteria outlined in the report;
- Where information has been provided by third parties, EIS has not undertaken any verification process, except where specifically stated in the report;
- EIS has not undertaken any assessment of off-site areas that may be potential contamination sources or may have been impacted by site contamination, except where specifically stated in the report;
- EIS accept no responsibility for potentially asbestos containing materials that may exist at the site.
 These materials may be associated with demolition of pre-1990 constructed buildings or fill material at the site;
- EIS have not and will not make any determination regarding finances associated with the site;
- Additional investigation work may be required in the event of changes to the proposed development or landuse. EIS should be contacted immediately in such circumstances;
- Material considered to be suitable from a geotechnical point of view may be unsatisfactory from a soil contamination viewpoint, and vice versa; and
- This report has been prepared for the particular project described and no responsibility is accepted for the use of any part of this report in any other context or for any other purpose.



LIST OF IN-TEXT TABLES

Table 1-1: Guidelines	2
Table 2-1: Site Identification	3
Table 2-2: Summary of Groundwater Bores	5
Table 3-1: Summary of Historical Aerial Photos	7
Table 3-2: Summary of NSW EPA Online Records	9
Table 4-1: PCSM	10
Table 6-1: Report Limitations	12



IMPORTANT INFORMATION ABOUT THIS REPORT

These notes have been prepared by EIS to assist with the assessment and interpretation of this report.

The Report is based on a Unique Set of Project Specific Factors:

This report has been prepared in response to specific project requirements as stated in the EIS proposal document which may have been limited by instructions from the client. This report should be reviewed, and if necessary, revised if any of the following occur:

- The proposed land use is altered;
- The defined subject site is increased or sub-divided;
- The proposed development details including size, configuration, location, orientation of the structures or landscaped areas are modified;
- The proposed development levels are altered, eg addition of basement levels; or
- Ownership of the site changes.

EIS/J&K will not accept any responsibility whatsoever for situations where one or more of the above factors have changed since completion of the assessment. If the subject site is sold, ownership of the assessment report should be transferred by EIS to the new site owners who will be informed of the conditions and limitations under which the assessment was undertaken. No person should apply an assessment for any purpose other than that originally intended without first conferring with the consultant.

Changes in Subsurface Conditions:

Subsurface conditions are influenced by natural geological and hydrogeological process and human activities. Groundwater conditions are likely to vary over time with changes in climatic conditions and human activities within the catchment (e.g. water extraction for irrigation or industrial uses, subsurface waste water disposal, construction related dewatering). Soil and groundwater contaminant concentrations may also vary over time through contaminant migration, natural attenuation of organic contaminants, ongoing contaminating activities and placement or removal of fill material. The conclusions of an assessment report may have been affected by the above factors if a significant period of time has elapsed prior to commencement of the proposed development.

This Report is based on Professional Interpretations of Factual Data:

Site assessments identify actual subsurface conditions at the actual sampling locations at the time of the investigation. Data obtained from the sampling and subsequent laboratory analyses, available site history information and published regional information is interpreted by geologists, engineers or environmental scientists and opinions are drawn about the overall subsurface conditions, the nature and extent of contamination, the likely impact on the proposed development and appropriate remediation measures.

Actual conditions may differ from those inferred, because no professional, no matter how qualified, and no subsurface exploration program, no matter how comprehensive, can reveal what is hidden by earth, rock and time. The actual interface between materials may be far more gradual or abrupt than an assessment indicates. Actual conditions in areas not sampled may differ from predictions. Nothing can be done to prevent the unanticipated, but steps can be taken to help minimise the impact. For this reason, site owners should retain the services of their consultants throughout the development stage of the project, to identify variances, conduct additional tests which may be needed, and to recommend solutions to problems encountered on site.

Assessment Limitations:

Although information provided by a site assessment can reduce exposure to the risk of the presence of contamination, no environmental site assessment can eliminate the risk. Even a rigorous professional assessment may not detect all contamination on a site. Contaminants may be present in areas that were not surveyed or sampled, or may migrate to areas which showed no signs of contamination when sampled. Contaminant analysis cannot possibly cover every type of contaminant which may occur; only the most likely contaminants are screened.

Misinterpretation of Site Assessments by Design Professionals:

Costly problems can occur when other design professionals develop plans based on misinterpretation of an assessment report. To minimise problems associated with misinterpretations, the environmental consultant should be retained to work with appropriate professionals to explain relevant findings and to review the adequacy of plans and specifications relevant to contamination issues.

Stage 1 Environmental Site Assessment 171-189 Parramatta Road, Granville, NSW 2142

EIS Ref: E27710KGrpt



Logs Should not be Separated from the Assessment Report:

Borehole and test pit logs are prepared by environmental scientists, engineers or geologists based upon interpretation of field conditions and laboratory evaluation of field samples. Logs are normally provided in our reports and these should not be re-drawn for inclusion in site remediation or other design drawings, as subtle but significant drafting errors or omissions may occur in the transfer process. Photographic reproduction can eliminate this problem, however contractors can still misinterpret the logs during bid preparation if separated from the text of the assessment. If this occurs, delays, disputes and unanticipated costs may result. In all cases it is necessary to refer to the rest of the report to obtain a proper understanding of the assessment. Please note that logs with the 'Environmental Log' header are not suitable for geotechnical purposes as they have not been peer reviewed by a Senior Geotechnical Engineer.

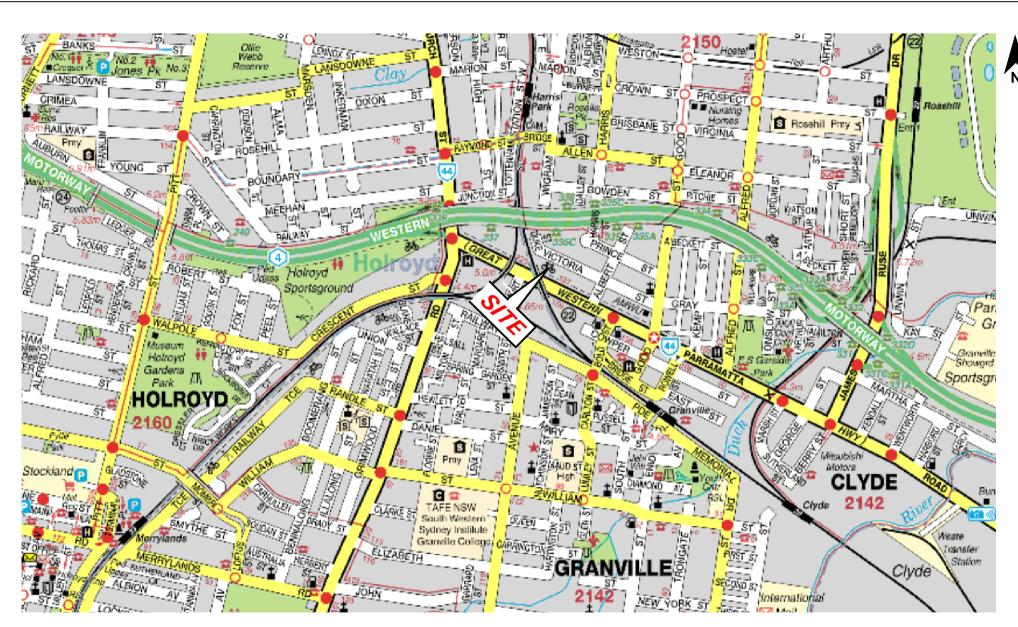
To reduce the likelihood of borehole and test pit log misinterpretation, the complete assessment should be available to persons or organisations involved in the project, such as contractors, for their use. Denial of such access and disclaiming responsibility for the accuracy of subsurface information does not insulate an owner from the attendant liability. It is critical that the site owner provides all available site information to persons and organisations such as contractors.

Read Responsibility Clauses Closely:

Because an environmental site assessment is based extensively on judgement and opinion, it is necessarily less exact than other disciplines. This situation has resulted in wholly unwarranted claims being lodged against consultants. To help prevent this problem, model clauses have been developed for use in written transmittals. These are definitive clauses designed to indicate consultant responsibility. Their use helps all parties involved recognise individual responsibilities and formulate appropriate action. Some of these definitive clauses are likely to appear in the environmental site assessment, and you are encouraged to read them closely. Your consultant will be pleased to give full and frank answers to any questions.



REPORT FIGURES



NOTES:

Figure 1 has been recreated from UBD on disc (version 5.0). Figure is not to scale.

Reference should be made to the report text for a full understanding of this plan.

EIS
ENVIRONMENTAL INVESTIGATION SERVICES

Project Number:	Title:	
E27710KG	Site Location	Plan

Figure:

171-189 Parramatta Rd Granville, NSW 2142




LEGEND:

Approximate site boundary

NOTES: Figure 2 has been recreated from SixMaps

The borehole locations presented on this plan have been established from site measurements only and should not be construed as survey points.

Reference should be made to the report text for a full understanding of this plan.



EIS						
ENVIRONMENTAL INVESTIGATION SERVICES						

Project Number:	Title:
E27710KG	Site Features Plan
Figure: 2	Address: 171-189 Parramatta Ro Granville, NSW 2142

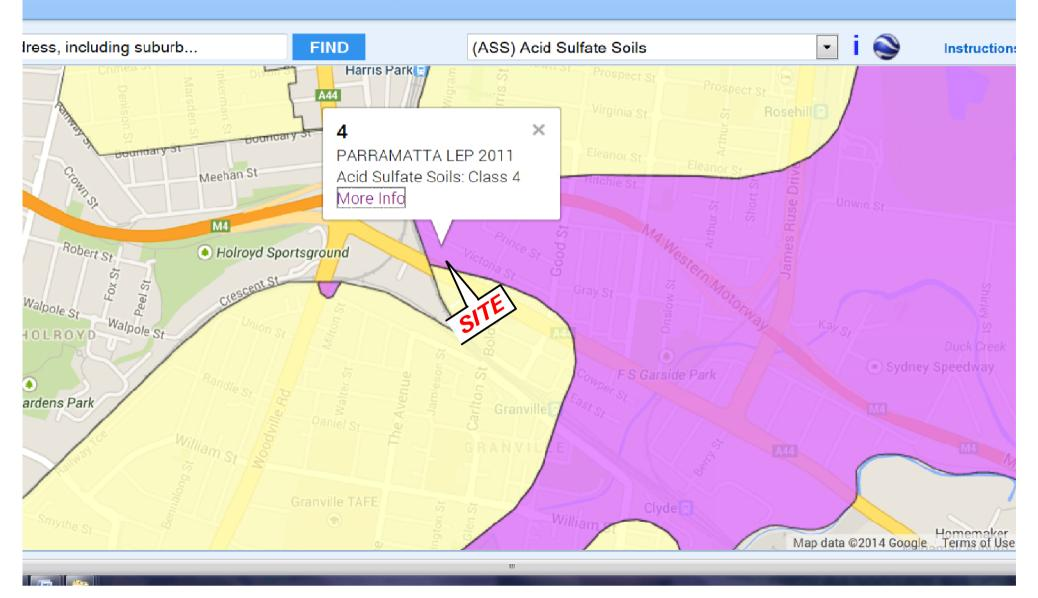


REPORT APPENDICES



Appendix A: Site Information

Parramatta Local Environmental Plan 2011

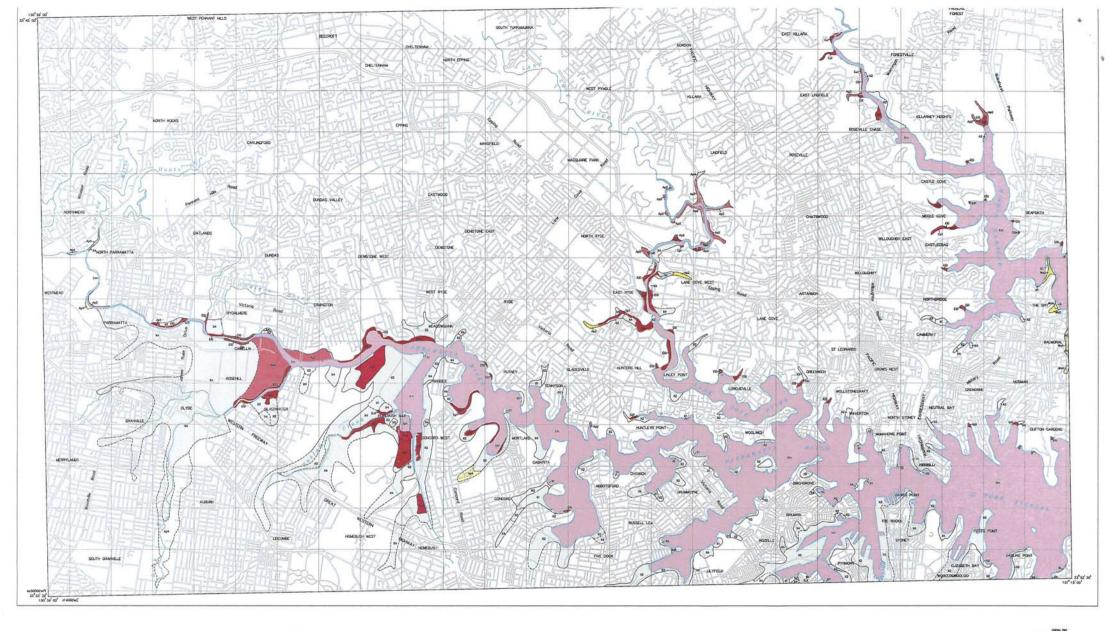


Clause 6.1 Acid sulfate soils

- (1) The objective of this clause is to ensure that development does not disturb, expose or drain acid sulfate soils and cause environmental damage.
- (2) Development consent is required for the carrying out of works described in the Table to this subclause on land shown on the Acid Sulfate Soils Map as being of the class specified for those works.

Class of land	Works			
1	Any works.			
2	Works below natural ground surface. Works by which the watertable is likely to be lowered			
3	Works more than 1 metre below the natural ground surface. Works by which the watertable is likely to be lowered more than 1 metre below the natural ground surface.			
4	Works more than 2 metres below the natural ground surface. Works by which the watertable is likely to be lowered more than 2 metres below the natural ground surface.			
5	Works within 500 metres of adjacent Class 1,2,3 or 4 land that is below 5 metres Australian Height Datum by which the watertable is likely to be lowered below 1 metre Australian Height Datum on adjacent Class 1,2,3 or 4 land.			

- (3) Development consent must not be granted under this clause for the carrying out of works unless an acid sulfate soils management plan has been prepared for the proposed works in accordance with the Acid Sulfate Soils Manual and has been provided to the consent authority.
- (4) Despite subclause (2), development consent is not required under this clause for the carrying out of works if:
 - (a) a preliminary assessment of the proposed works prepared in accordance with the Acid Sulfate Soils Manual indicates that an acid sulfate soils management plan is not required for the works, and
 - (b) the preliminary assessment has been provided to the consent authority and the consent authority has confirmed the assessment by notice in writing to the person proposing to carry out the works.
- (5) Despite subclause (2), development consent is not required under this clause for the carrying out of any of the following works by a public authority (including ancillary work such as excavation, construction of access ways or the supply of power):
 - (a) emergency work, being the repair or replacement of the works of the public authority required to be carried out urgently because the works have been damaged, have ceased to function or pose a risk to the environment or to public health and safety,
 - (b) routine maintenance work, being the periodic inspection, cleaning, repair or replacement of the works of the public authority (other than work that involves the disturbance of more than 1 tonne of soil),
 - (c) minor work, being work that costs less than \$20,000 (other than drainage work).
- (6) Despite subclause (2), development consent is not required under this clause to carry out any works if:
 - (a) the works involve the disturbance of less than 1 tonne of soil, such as occurs in carrying out agriculture, the construction or maintenance of drains, extractive industries, dredging, the construction of artificial water bodies (including canals, dams and detention basins), foundations or flood mitigation works, or
 - (b) the works are not likely to lower the watertable.





Map Dass Description	Depth to Acid Sulfate Soil Materios		Environmental Risk	Typical Landform Types
HICH PROBABILITY	lime note Soften molerate.		Some enhanced for I better sediment are deleted by solicities such as analysis	Soliton sediments of blook legions, Gall ground, rivers and authorise.
Hip princilly of occurrent of soit autits will rectaring within the soil profits	100	Al or near the grand parties.	Some environments risk if soid subtries soil credenies are defunded by scholler sout on shidon arthropy, cosmotion or diversy.	Sabarine compa, intertible flats and suprobles forts.
entermet of opposite his hop autide for the retire of soil addle soil rederits.	118	Witte 1 major of the grand serious.	Serve universal de F est adula sel retribi un district presidire sub se adule disegu secretar er saring	Low shrist jaims, estudies emplains, estudies emplaisables, estudies emplaisables, estudies emplaisables,
ed my to bailed by should an electron andmenta.		Science 1 and 3 matter juice the grand school	Environmental ren il custi sullata sull'instructura qui distributa sull'un cum con proposition for product, dans su' conquidata.	that pits, dail may, dail been so unqui
		State for 3 mins bive to great artics.*	Entermental rise If soil validor and meterials are disturbed by scholars auch on deep executions, -up, any structure barealisms or deep darks.	(inclui tome and emplies, durid pairs and during secret in mouther readen of salabouries.
LOW PROBABILITY	Salar under land	Sultan audinosis.	The najority of these tenderms are not expected to contain soil soften and restands. Therefore, and recognised in greatly not offenced by soils soften soils.	Erected during place and seems derivated by Solid patriority. These and storm derivated by amility solid.
materials with the end profes.		At or new the ground surface.	Never, Ney today connece my to hard, speaks not sundate all entermine all a list probably of connece. Districts of been so notice of real is an extrement risk but all any with shoulds not light of disclosure.	Platterin jobs Lacutine and durid Sottom auditerio
The environment of deposition has generally not been subdis- for the formation of voice subtice and memories. Sed mediums are offers Philosophe in ogs.		With I mits of the grand serious.		
Aud author and metamin, if present, one operation and may be burked by distant or windbown andmarks.		listens I and J cultur been the grand action.		
		Order No 3 name have the grant select."	1	
NO KNOWN OCCURRENCE		to true concess of our arts, and orders	Test annual attitue of the trial attention of order	



The of the 12 days of some and the 25 days and of the 25 days and the 25 days

LANDFORM CODES							
Landform Process Class		s Londform Dement			Devotion*		
	- Audio		- Autyre	4	Leves Tor	0 0-1 m	
	Male		Batterey		Gross	11-2 m	
	Seat		More Saltranta		Pos	2-24=	
t	Courte		Domé		Smpkin	4 Hm	
	Leathe		Den .		Serry		
1	Jeany		. Hebetie Serry	-	Sales	Additional	

OF PRIVATE OF SEA SHAPE AND SEA OF SEA SHAPE AND SEA SHAPE





Job No 8265393

Phone: 1100 www.1100.com.au

Caller Details

Contact:

Mr Para Bokalawela

Caller Id: 1258868

Phone: 0298885000

Company:

Environmental Investigation Services

Macquarie Park NSW 2113

Mobile: 0425859209 0298885004

Address:

115 Wicks Road

Email:

pbokalawela@jkgroup.net.au

Dig Site and Enquiry Details

WARNING: The map below only displays the location of the proposed dig site and does not display any asset owners' pipe or cables. The area highlighted has been used only to identify the participating asset owners, who will send information to you directly.



Notes/Description of Works:

Not Supplied

User Reference: Granville-E27710KG Working on Behalf of:

Private

Enquiry Date:

Start Date:

End Date:

27/08/2014

30/08/2014

03/09/2014

Address:

177-189 Parramatta Road Granville NSW 2142

Job Purpose:

Design

Planning & Design

Onsite Activity: Location of Workplace: Private Property Location in Road:

Not Supplied

- Check that the location of the dig site is correct. If not you must submit a new enquiry.
- Should the scope of works change, or plan validity dates expire, you must submit a new enquiry.
- Do NOT dig without plans. Safe excavation is your responsibility. If you do not understand the plans or how to proceed safely, please contact the relevant asset owners.

Your Responsibilities and Duty of Care

- If plans are not received within 2 working days, contact the asset owners directly & quote their Sequence No.
- ALWAYS perform an onsite inspection for the presence of assets. Should you require an onsite location, contact the asset owners directly. Please remember, plans do not detail the exact location of assets.
- Pothole to establish the exact location of all underground assets using a hand shovel, before using heavy machinery.
- Ensure you adhere to any State legislative requirements regarding Duty of Care and safe digging requirements.
- If you damage an underground asset you MUST advise the asset owner immediately.
- By using this service, you agree to Privacy Policy and the terms and disclaimers set out at www.1100.com.au
- For more information on safe excavation practices, visit www.1100.com.au

Asset Owner Details

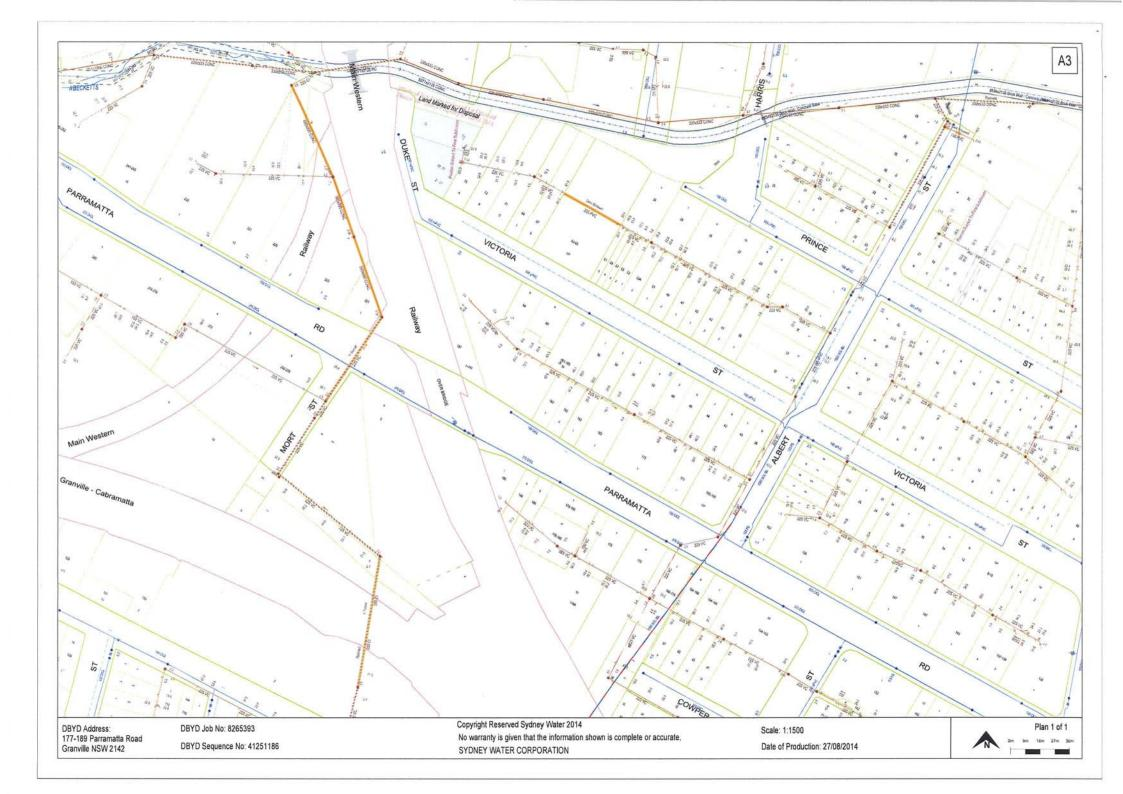
The assets owners listed below have been requested to contact you with information about their asset locations within 2 working days. Additional time should be allowed for information issued by post. It is your responsibility to identify the presence of any underground assets in and around your proposed dig site. Please be aware, that not all asset owners are registered with the Dial Before You Dig service, so it is your responsibility to identify and contact any asset owners not listed here directly.

Asset owners highlighted by asterisks ** require that you visit their offices to collect plans.

Asset owners highlighted with a hash require that you call them to discuss your enquiry or to obtain plans.

Seq. No.	Authority Name	Phone	Status
41251180	AAPT / PowerTel, NSW	1800786306	NOTIFIED
41251182	Endeavour Energy	0298534161	NOTIFIED
·	Jemena Gas West	1300880906	NOTIFIED
	Nextgen, NCC - NSW	1800336886	NOTIFIED
	Optus and/or Uecomm, Nsw	1800505777	NOTIFIED
	PIPE Networks, Nsw	1800201100	NOTIFIED
41251186	Sydney Water	132092	NOTIFIED
l l	Telstra NSW, Central	1800653935	NOTIFIED
41251178	Verizon Business (Nsw)	0294345000	NOTIFIED

END OF UTILITIES LIST





WARNING: This document is confidential and may also be privileged. Confidentiality nor privilege is not waived or destroyed by virtue of it being transmitted to an incorrect addressee. Unauthorised use of the contents is therefore strictly prohibited. Any information contained in this document that has been extracted from our records is believed to be accurate, but no responsibility is assumed for any error or omission.

Optus Plans and information supplied are valid for 30 days from the date of issue. If this timeline has elapsed please raise a new enquiry.

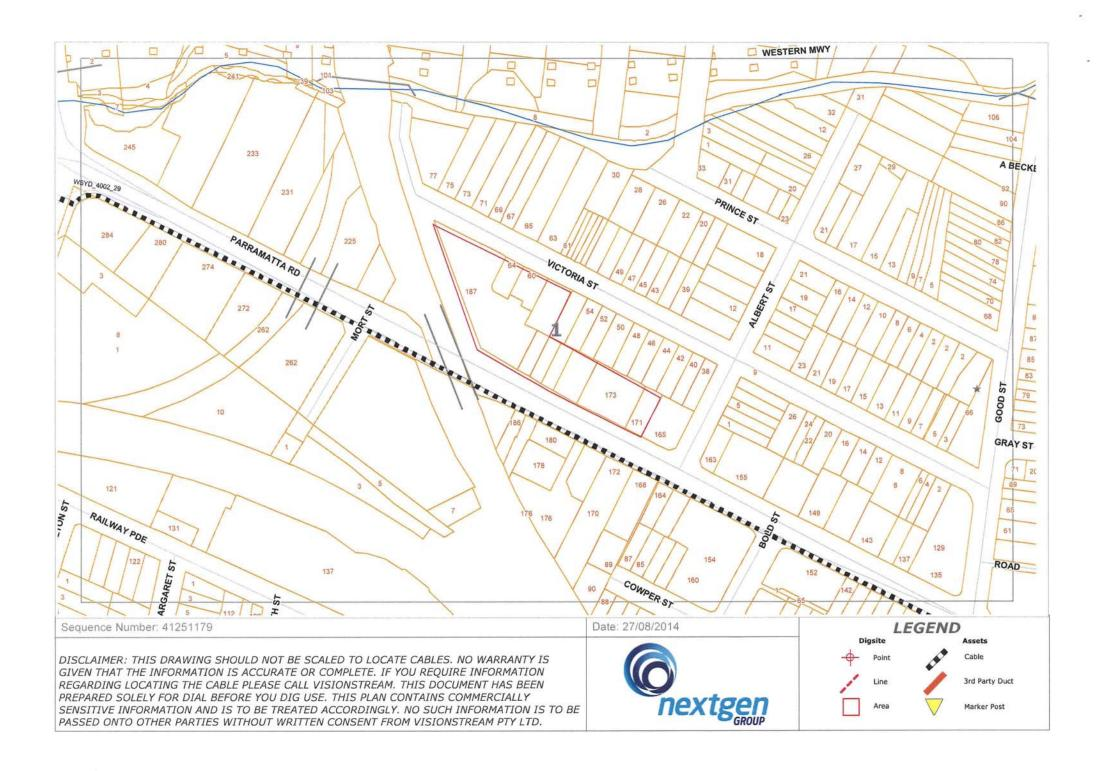
Sequence Number: 41251184

7700

For all Optus DBYD plan enquiries – Email: Fibre.Locations@optus.net.au For urgent onsite assistance contact 1800 505 777 Optus Limited ACN 052 833 208



Date Generated: 27/08/2014





Response Cover Letter

27/08/2014

AAPT (PowerTel) Limited GPO Box 7041 Sydney 2001 Phone: 1800 786 306 A/H: 1800 786 306

To:

Mr Para Bokalawela (Customer ID: 1258868) Environmental Investigation Services 115 Wicks Road Macquarie Park, NSW 2113

Email:

pbokalawela@jkgroup.net.au

Phone:

0298885000

Fax:

0298885004

Mobile:

0425859209

Dear Mr Para Bokalawela,

In relation to your enquiry at the below address, AAPT (PowerTel) advises as follows.

Assets Affected: No Assets Affected

The records of AAPT (PowerTel) Limited disclose that there are NO underground FIBRE OPTIC/TELECOMMUNICATIONS cables in the vicinity of the above enquiry.

Sequence No:

41251180

Location:

177-189 Parramatta Road Granville, NSW 2142

Commencement Date:

30/08/2014 12:00:00 AM

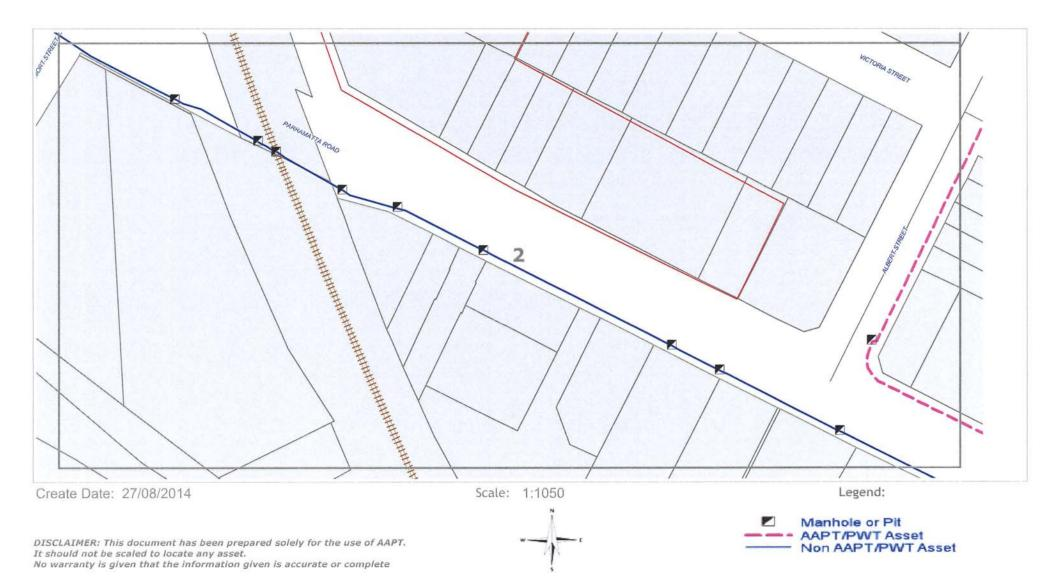


NOASSETAFFECTED

Sequence Number: 41251180



Address: 177-189 Parramatta Road, Granville, NSW, 2142





NOASSETAFFECTED

Sequence Number: 41251180



Address: 177-189 Parramatta Road, Granville, NSW, 2142



Create Date: 27/08/2014

DISCLAIMER: This document has been prepared solely for the use of AAPT. It should not be scaled to locate any asset. No warranty is given that the information given is accurate or complete





NOASSETAFFECTED

Sequence Number: 41251180



Address: 177-189 Parramatta Road, Granville, NSW, 2142



DISCLAIMER: This document has been prepared solely for the use of AAPT. It should not be scaled to locate any asset.

No warranty is given that the information given is accurate or complete







Level 17, PIPE Networks House, 127 Creek Street, Brisbane 4000 PH:(07) 3233 9895 FAX:(07) 3233 9885

DBYD ENQUIRY RETURN:

PIPE Networks **DOES** own or operate telecommunications network infrastructure within the request area detailed above.

The affected network infrastructure is contained within the **Telstra** duct network and can be found listed on the appropriate **Telstra** duct Network plans.

THIS NETWORK IS VITAL TO OUR OPERATIONS AND AS SUCH, IT IS CRITICAL THAT **NO WORKS** COMMENCE WITHIN THE AREA UNTIL YOU HAVE RECEIVED AND APPRAISED THE TELSTRA DUCT PLANS FOR THIS AREA.

Due to continued network expansion, this network information can only be considered valid and accurate for 28 days from issue.

PIPE Networks will seek compensation for any damage to its network through negligence or ignorance of your duty of care.

PIPE NETWORKS
Ph (07) 3233 9895

Email: dbyd@pipenetworks.com

(for information specifically on this job only)

Para Bokalawela

From:

VerizonBusinessDigging - Sydney [verizonbusinessdigging@au.verizon.com]

Sent:

Thursday, 28 August 2014 9:16 AM

To:

'pbokalawela@jkgroup.net.au'

Subject:

RE: DBYD JOB:8265393 SEQ:41251178 - 177-189 Parramatta Road Granville NSW

****Verizon Business has no infrastructure at this location****

----Original Message----

From: Referrals@1100.com.au [mailto:Referrals@1100.com.au]

Sent: Wednesday, 27 August 2014 4:59 PM To: VerizonBusinessDigging - Sydney

Subject: DBYD JOB:8265393 SEQ:41251178 - 177-189 Parramatta Road Granville NSW 2142

DIAL BEFORE YOU DIG

Call 1100

PO Box 378 ABBOTSFORD, VIC 3067

Please be advised the person below has requested information about underground assets in your jurisdiction. You are required to respond within 2 working days and reference the Job Number, Sequence Number and the User Reference (where supplied).

[REFFERAL DETAILS]

MESSAGE VERSION NO= 1.0.8.6

FROM=

Dial Before You Dig

ENQUIRY MEDIUM= Web

TO= Stuart Stevens

UTILITY ID=

30204

COMPANY=

Verizon Business (Nsw)

ENQUIRY DATE=

27/08/2014 16:58

COMMENCEMENT DATE=

30/08/2014

COMPLETION DATE= SEQUENCE NO=

03/09/2014

JOB NUMBER=

41251178

PLANNING=

8265393

Yes

LARGE SCALE=

No

USER REF=

Granville-E27710KG

WORKING FOR AUTHORITY=Private **AUTHORITY NAME=**

Private

[CALLER DETAILS]

CUSTOMER ID=

1258868

CONTACT NAME=

Mr Para Bokalawela

COMPANY=

Environmental Investigation Services

ADDRESS= SUBURB=

115 Wicks Road Macquarie Park

STATE=

NSW

POSTCODE=

2113

TELEPHONE=

0298885000

MOBILE=

0425859209

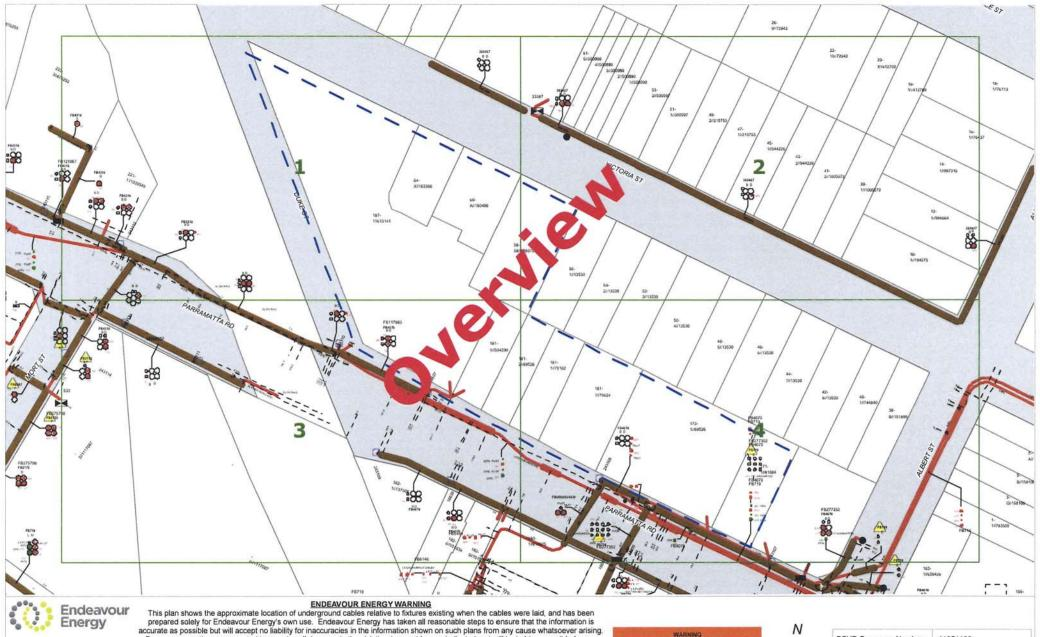
FAX NUMBER=

0298885004

EMAIL ADDRESS=

pbokalawela@jkgroup.net.au

[LOCATION DETAILS]





Persons excavating are expected to exercise all due care in the vicinity where cables are indicated and will be held responsible for any damage caused to Endeavour Energy's property.

WARNING **ASBESTOS**

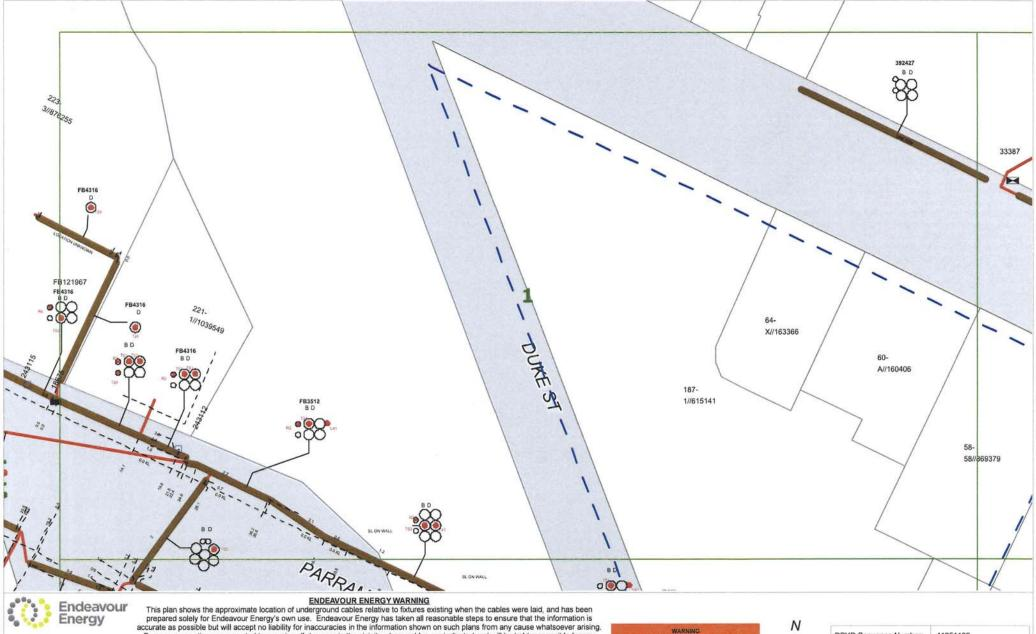
ALL ELECTRICAL APPARATUS SHALL BE CONSIDERED LIVE UNTIL PROVED DE-ENERGISED, Contact with live electrical apparatus will cause severe injury or death.

Those excavating near Endeavour Energy's cables should be aware that ASBESTOS OR ASBESTOS - CONTAINING MATERIAL MAY BE PRESENT in Endeavour Energy's underground assets and that Organo-Chloride Pesticides(OCP) may be present in some subtransmission trenches

WARNING
THIS EXCAVATION IS IN THE VICINITY OF
ENDEAVOUR ENERGY TRANSMISSION, PILOT,
COMMUNICATION OR FIBRE OF FIG CABLES
PILEASE RINS 3833 7121 to MOB. 0407 468 626
4 WORKING DAYS BEFORE COMMENCING WORK



DBYD Sequence Number:	41251182
Issued Date:	28/08/2014





WARNING

ASBESTOS

Persons excavating are expected to exercise all due care in the vicinity where cables are indicated and will be held responsible for any damage caused to Endeavour Energy's property. ALL ELECTRICAL APPARATUS SHALL BE CONSIDERED LIVE UNTIL PROVED DE-ENERGISED.

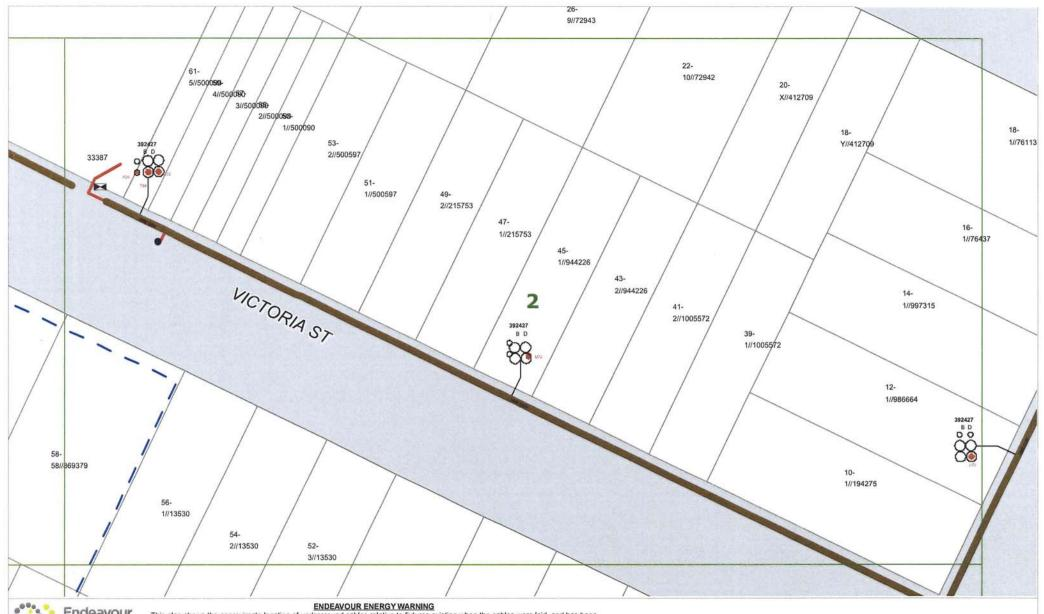
Contact with live electrical apparatus will cause severe injury or death.

Those excavating near Endeavour Energy's cables should be aware that ASBESTOS OR ASBESTOS - CONTAINING MATERIAL MAY BE PRESENT in Endeavour Energy's underground assets and that Organo-Chloride Pesticides(OCP) may be present in some subtransmission trenches

THIS EXCAVATION IS IN THE VICINITY OF ENDEAVOUR ENERGY TRANSMISSION, PILOT, COMMUNICATION OR FIBRE OPTIC CABLES PLEASE RING 9853 7121 or MOB. 0407 468 626 4 WORKING DAYS BEFORE COMMENCING WORK



DBYD Sequence Number:	41251182	
Issued Date:	28/08/2014	





ENDEAVOUR ENERGY WARNING

This plan shows the approximate location of underground cables relative to fixtures existing when the cables were laid, and has been prepared solely for Endeavour Energy's own use. Endeavour Energy has taken all reasonable steps to ensure that the information is accurate as possible but will accept no liability for inaccuracies in the information shown on such plans from any cause whatsoever arising. Persons excavating are expected to exercise all due care in the vicinity where cables are indicated and will be held responsible for any damage caused to Endeavour Energy's property.

WARNING **ASBESTOS**

ALL ELECTRICAL APPARATUS SHALL BE CONSIDERED LIVE UNTIL PROVED DE-ENERGISED. Contact with live electrical apparatus will cause severe injury or death.

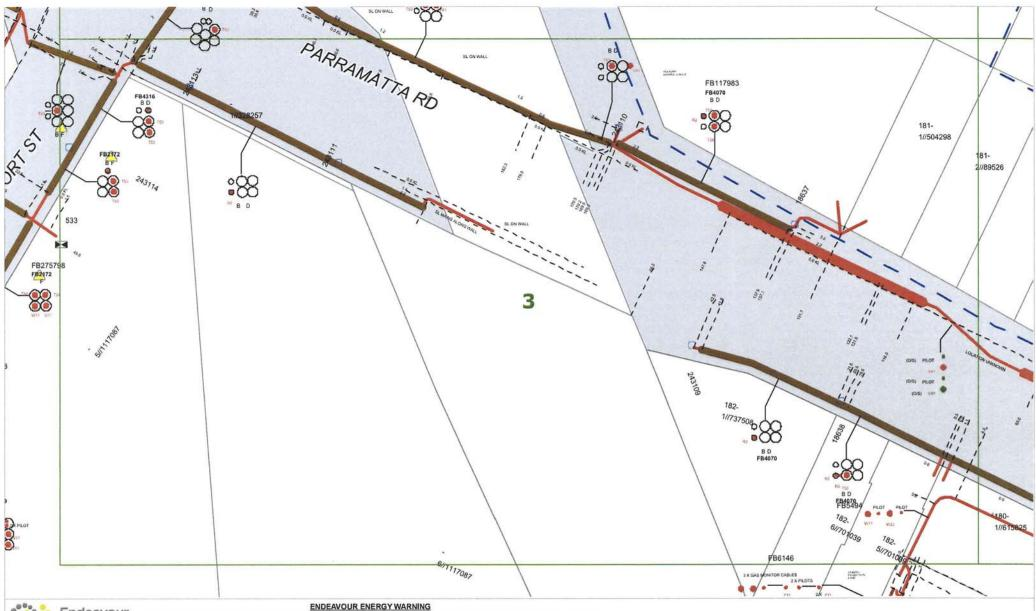
Those excavating near Endeavour Energy's cables should be aware that ASBESTOS OR ASBESTOS - CONTAINING MATERIAL MAY BE PRESENT in Endeavour Energy's underground assets and that Organo-Chloride Pesticides(OCP) may be present in some subtransmission trenches

WARNING THIS EXCAVATION IS IN THE VICINITY OF ENDEAVOUR ENERGY TRANSMISSION, PILOT, COMMUNICATION OR FIBRE OPTIC CABLES PLEASE RING 9853 7121 or MDB, 8407 468 626 4 WORKING DAYS BEFORE COMMENCING WORK



DBYD Sequence Number:	41251182
Issued Date:	28/08/2014

DO NOT SCALE





WARNING **ASBESTOS**

ENDEAVOUR ENERGY WARNING

This plan shows the approximate location of underground cables relative to fixtures existing when the cables were laid, and has been prepared solely for Endeavour Energy's own use. Endeavour Energy has taken all reasonable steps to ensure that the information is accurate as possible but will accept no liability for inaccuracies in the information shown on such plans from any cause whatsoever arising. Persons excavating are expected to exercise all due care in the vicinity where cables are indicated and will be held responsible for any damage caused to Endeavour Energy's property.

> ALL ELECTRICAL APPARATUS SHALL BE CONSIDERED LIVE UNTIL PROVED DE-ENERGISED. Contact with live electrical apparatus will cause severe injury or death.

Those excavating near Endeavour Energy's cables should be aware that ASBESTOS OR ASBESTOS - CONTAINING MATERIAL MAY BE PRESENT in Endeavour Energy's underground assets and that Organo-Chloride Pesticides(OCP) may be present in some subtransmission trenches

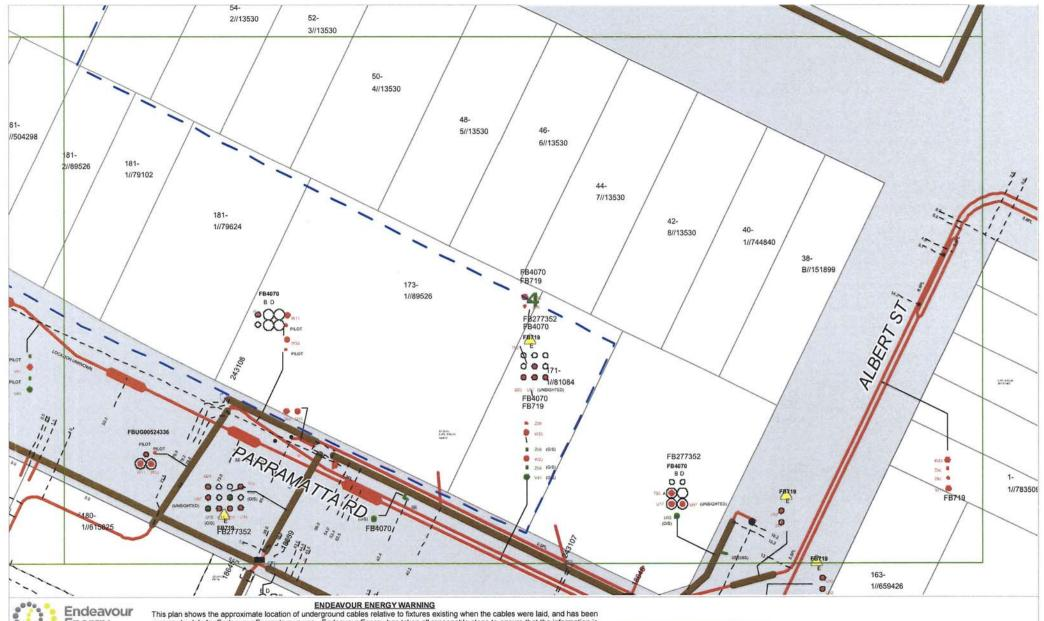
THIS EXCAVATION IS IN THE VICINITY OF ENDEAVOUR ENERGY TRANSMISSION, PILOT COMMUNICATION OR FIBRE OPTIC CABLES PLEASE RING 9853 7121 or MOB: 0407 468 626 4 WORKING DAYS BEFORE COMMENCING WORK



A	1
T	1
OO NOT SCALE	

Issued Date:

DBYD Sequence Number: 41251182 28/08/2014





WARNING

ASBESTOS

This plan shows the approximate location of underground cables relative to fixtures existing when the cables were laid, and has been prepared solely for Endeavour Energy's own use. Endeavour Energy has taken all reasonable steps to ensure that the information is accurate as possible but will accept no liability for inaccuracies in the information shown on such plans from any cause whatsoever arising. Persons excavating are expected to exercise all due care in the vicinity where cables are indicated and will be held responsible for any damage caused to Endeavour Energy's property.

> ALL ELECTRICAL APPARATUS SHALL BE CONSIDERED LIVE UNTIL PROVED DE-ENERGISED. Contact with live electrical apparatus will cause severe injury or death.

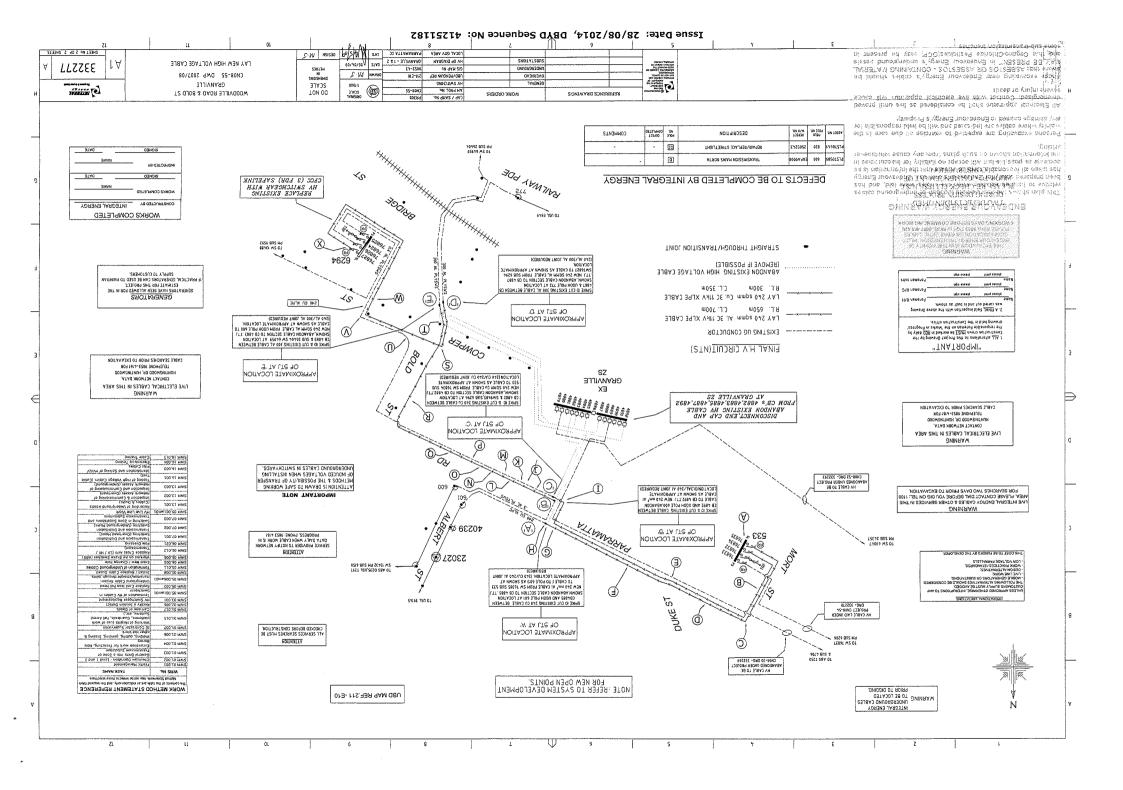
Those excavating near Endeavour Energy's cables should be aware that ASBESTOS OR ASBESTOS - CONTAINING MATERIAL MAY BE PRESENT in Endeavour Energy's underground assets and that Organo-Chloride Pesticides(OCP) may be present in some subtransmission trenches

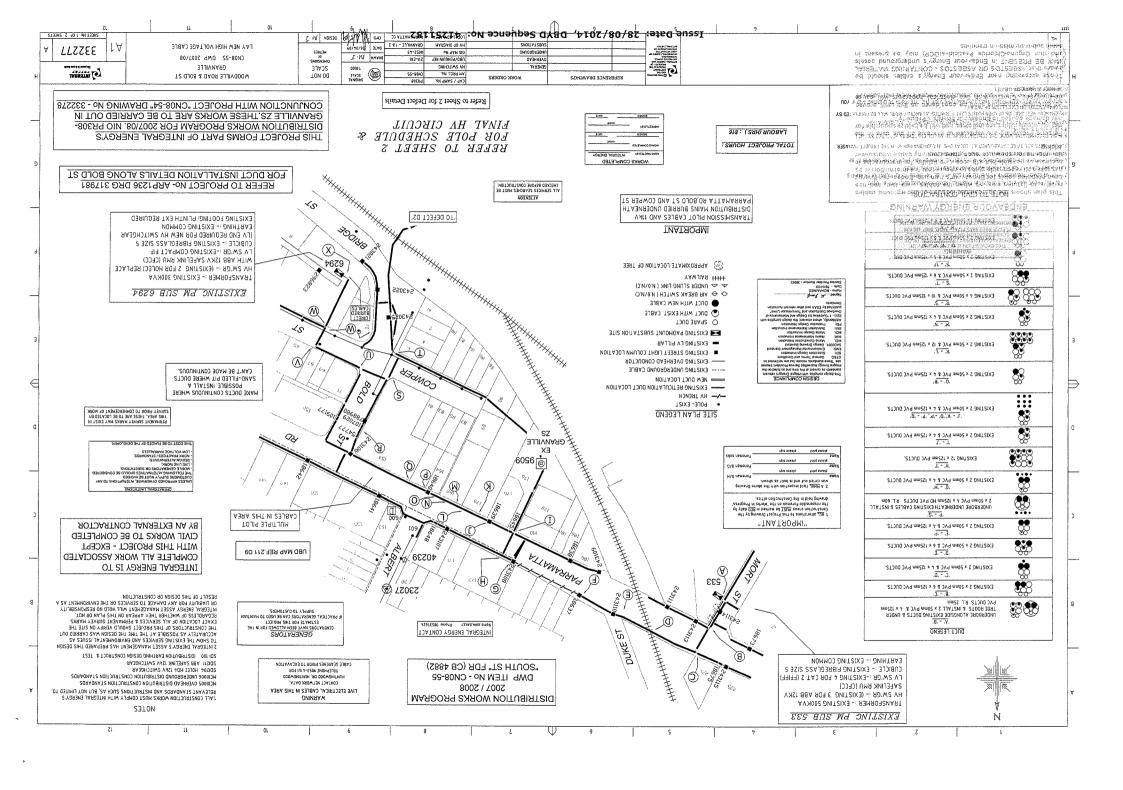
THIS EXCAVATION IS IN THE VICINITY OF ENDEAVOUR ENERGY TRANSMISSION, PILOT COMMUNICATION OR FIBRE OPTIC GABLES PLEASE RING 9853 7121 or MOB. 0407 468 626 WORKING DAYS BEFORE COMMENCING WORK

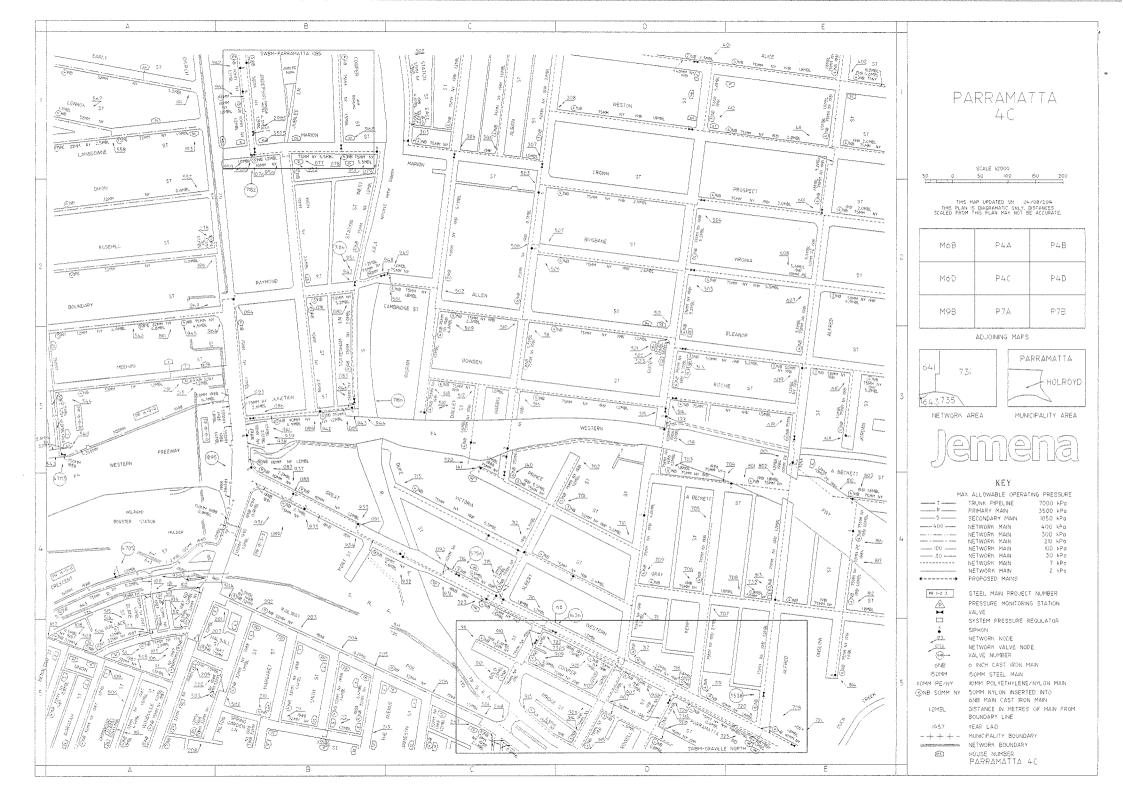


DBYD Sequence Number:	41251182
Issued Date:	28/08/2014

DO NOT SCALE









Selected Site Photos of September 2014





Existing furniture shop, view from Parramatta Road.



Fibro cottage at Victoria Street.





Possible stockpile of soil at the western section of the site.



Fill (with fibro fragments) on the surface at western section of the site.





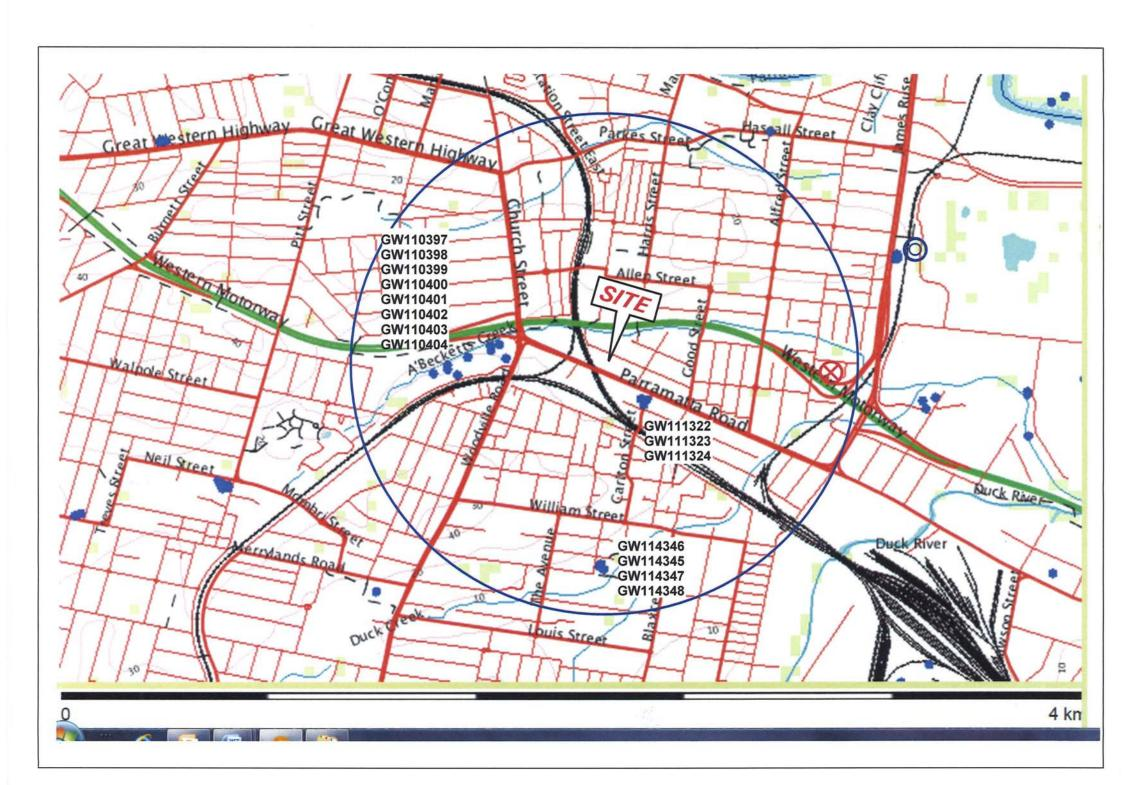
Scrap metal and demolition/building material stored at the western section of the site.



View from the Victoria Street at the back entrance to the furniture shop. A stockpile of soil can be seen on the concrete paved carpark.



Groundwater Bore Records



Groundwater Works Summary

For information on the meaning of fields please see <u>Glossary</u> Document Generated on Tuesday, September 16, 2014

Print Report

Works Details Site Details Form A Licensed Construction Water Bearing Zones Drillers Log

Work Requested -- GW110396

Works Details (top)

GROUNDWATER NUMBER GW110396

LIC-NUM 10BL160282

AUTHORISED-PURPOSES MONITORING BORE

INTENDED-PURPOSES MONITORING BORE

WORK-TYPE Well

WORK-STATUS

CONSTRUCTION-METHOD Auger - Solid Flight

OWNER-TYPE Private

COMMENCE-DATE

COMPLETION-DATE 1996-06-26

FINAL-DEPTH (metres) 7.00

DRILLED-DEPTH (metres) 7.00

CONTRACTOR-NAME

DRILLER-NAME

PROPERTY N/A

GWMA -

GW-ZONE -

STANDING-WATER-LEVEL

SALINITY

YIELD

Site Details (top)

REGION 10 - SYDNEY SOUTH COAST

RIVER-BASIN

AREA-DISTRICT

CMA-MAP

GRID-ZONE

SCALE

ELEVATION

ELEVATION-SOURCE

NORTHING 6255114.00

EASTING 315243.00

LATITUDE 33 49' 41"

LONGITUDE

151 0' 13"

GS-MAP

AMG-ZONE

56

COORD-SOURCE

REMARK

Form-A (top)

COUNTY

CUMBERLAND

PARISH

LIBERTY PLAINS

PORTION-LOT-DP 10//808585

Licensed (top)

COUNTY

CUMBERLAND

PARISH

LIBERTY PLAINS

PORTION-LOT-DP 10 808585

Construction (top)

Negative depths indicate Above Ground Level; H-Hole; P-Pipe; OD-Outside Diameter; ID-Inside Diameter; C-Cemented; SL-Slot Length; A-Aperture; GS-Grain Size; Q-Quantity

HOLE- NO	PIPE- NO	COMPONENT- CODE	COMPONENT- TYPE	DEPTH- FROM (metres)	DEPTH- TO (metres)	OD ID INTERVAL	DETAIL
1		Hole	Hole	0.00	7.00	125	Auger - Solid Flight
1	1	Casing	P.V.C.	0.00	7.00	60	Screwed; Seated on Bottom
1	1	Opening	Slots - Horizontal	4.00	7.00	60	PVC; SL: 3mm; A: .45mm
1		Annulus	Waterworn/Rounded	3.00	7.00		Graded; GS: 0- 2mm

Water Bearing Zones (top)

no details

Drillers Log (top)

FROM TO THICKNESS DESC

GEO-MATERIAL COMMENT

0.00

0.30 0.30

FILL,LOOSE,BROWN,SANDY

Groundwater Works Summary

For information on the meaning of fields please see <u>Glossary</u> Document Generated on Tuesday, September 16, 2014

Print Report

Works Details Site Details Form A Licensed Construction Water Bearing Zones Drillers Log

Work Requested -- GW110397

Works Details (top)

GROUNDWATER NUMBER GW110397

LIC-NUM 10BL160282

AUTHORISED-PURPOSES MONITORING BORE

INTENDED-PURPOSES MONITORING BORE

WORK-TYPE Well

WORK-STATUS

CONSTRUCTION-METHOD Auger - Solid Flight

OWNER-TYPE Private

COMMENCE-DATE

COMPLETION-DATE 1996-03-06

FINAL-DEPTH (metres) 5.00

DRILLED-DEPTH (metres) 5.00

CONTRACTOR-NAME

DRILLER-NAME

PROPERTY N/A

GWMA -

GW-ZONE -

STANDING-WATER-LEVEL

SALINITY

YIELD

Site Details (top)

REGION 10 - SYDNEY SOUTH COAST

6255015.00

RIVER-BASIN

AREA-DISTRICT

CMA-MAP

GRID-ZONE

SCALE

ELEVATION

ELEVATION-SOURCE

NORTHING

EASTING 315067.00

CASTING 315067.00

LATITUDE 33 49' 44"

LONGITUDE

151 0' 6"

GS-MAP

AMG-ZONE

56

COORD-SOURCE

REMARK

Form-A (top)

COUNTY

CUMBERLAND

PARISH

LIBERTY PLAINS

PORTION-LOT-DP 10//808585

Licensed (top)

COUNTY

CUMBERLAND

PARISH

LIBERTY PLAINS

PORTION-LOT-DP 10 808585

Construction (top)

Negative depths indicate Above Ground Level;H-Hole;P-Pipe;OD-Outside Diameter; ID-Inside Diameter;C-Cemented;SL-Slot Length;A-Aperture;GS-Grain Size;Q-Quantity

HOLE- NO	PIPE- NO	COMPONENT- CODE	COMPONENT- TYPE	DEPTH- FROM (metres)	DEPTH- TO (metres)	OD ID INTERVAL	DETAIL
1		Hole	Hole	0.00	5.00	125	Auger - Solid Flight
1	1	Casing	P.V.C.	0.00	5.00	60	Screwed; Seated on Bottom
1	1	Opening	Slots - Horizontal	2.00	5.00	60	PVC; SL: 3mm; A: .45mm
1		Annulus	Waterworn/Rounded	1.50	5.00		Graded; GS: 0- 2mm

Water Bearing Zones (top)

no details

Drillers Log (top)

FROM TO THICKNESS DESC

GEO-MATERIAL COMMENT

0.00

1.50 1.50

FILL, CLAY, SOFT BROWN, PLASTIC

Groundwater Works Summary

For information on the meaning of fields please see <u>Glossary</u> Document Generated on Tuesday, September 16, 2014

Print Report

Works Details Site Details Form A Licensed Construction Water Bearing Zones Drillers Log

Work Requested -- GW110398

Works Details (top)

GROUNDWATER NUMBER GW110398

LIC-NUM 10BL160282

AUTHORISED-PURPOSES MONITORING BORE

INTENDED-PURPOSES MONITORING BORE

WORK-TYPE Well

WORK-STATUS

CONSTRUCTION-METHOD Auger - Solid Flight

OWNER-TYPE Private

COMMENCE-DATE

COMPLETION-DATE 1996-06-26

FINAL-DEPTH (metres) 6.00

DRILLED-DEPTH (metres) 6.00

CONTRACTOR-NAME

DRILLER-NAME

PROPERTY N/A

GW-ZUNE -

STANDING-WATER-LEVEL

SALINITY

YIELD

Site Details (top)

REGION

10 - SYDNEY SOUTH COAST

RIVER-BASIN

AREA-DISTRICT

CMA-MAP

GRID-ZONE

SCALE

ELEVATION

ELEVATION-SOURCE

NORTHING

6254988.00

EASTING

315109.00

LATITUDE

33 49' 45"

LONGITUDE

151 0' 7"

GS-MAP

AMG-ZONE

56

COORD-SOURCE

REMARK

Form-A (top)

COUNTY

CUMBERLAND

PARISH

LIBERTY PLAINS

PORTION-LOT-DP 10//808585

Licensed (top)

COUNTY

CUMBERLAND

PARISH

LIBERTY PLAINS

PORTION-LOT-DP 10 808585

Construction (top)

Negative depths indicate Above Ground Level;H-Hole;P-Pipe;OD-Outside Diameter; ID-Inside Diameter;C-Cemented;SL-Slot Length;A-Aperture;GS-Grain Size;Q-Quantity

HOLE- NO	PIPE- NO	COMPONENT- CODE	COMPONENT- TYPE	DEPTH- FROM (metres)	DEPTH- TO (metres)	OD ID INTERVAL	DETAIL
1		Hole	Hole	0.00	6.00	125	Auger - Solid Flight
1	1	Casing	P.V.C.	0.00	6.00	60	Screwed; Seated on Bottom
1	Y	Opening	Slots - Horizontal	3.00	6.00	60	PVC; SL: 3mm; A: .45mm
1		Annulus	Waterworn/Rounded	2.50	6.00		Graded; GS: 0- 2mm

Water Bearing Zones (top)

no details

Drillers Log (top)

FROM TO THICKNESS DESC

GEO-MATERIAL COMMENT

0.00

0.50 0.50

FILL, ROAD BASE

Groundwater Works Summary

For information on the meaning of fields please see Glossary Document Generated on Tuesday, September 16, 2014

Print Report

Works Details Site Details Form A Licensed Construction Water Bearing Zones Drillers Log

Work Requested -- GW110399

Works Details (top)

GROUNDWATER NUMBER GW110399

LIC-NUM 10BL160282

AUTHORISED-PURPOSES MONITORING BORE

INTENDED-PURPOSES MONITORING BORE

WORK-TYPE Well

WORK-STATUS

CONSTRUCTION-METHOD Auger - Solid Flight

OWNER-TYPE Private

COMMENCE-DATE

COMPLETION-DATE 1996-06-26

FINAL-DEPTH (metres) 5.30 **DRILLED-DEPTH** (metres) 5.30

CONTRACTOR-NAME

DRILLER-NAME

PROPERTY N/A

GWMA

GW-ZONE

STANDING-WATER-LEVEL

SALINITY

YIELD

Site Details (top)

REGION 10 - SYDNEY SOUTH COAST

RIVER-BASIN

AREA-DISTRICT

CMA-MAP

GRID-ZONE

SCALE

ELEVATION

ELEVATION-SOURCE

NORTHING 6255074.00 **EASTING** 315306.00 33 49' 42" LATITUDE

LONGITUDE

151 0' 15"

GS-MAP

AMG-ZONE

56

COORD-SOURCE

REMARK

Form-A (top)

COUNTY

CUMBERLAND

PARISH

LIBERTY PLAINS

PORTION-LOT-DP 10//808585

Licensed (top)

COUNTY

CUMBERLAND

PARISH

LIBERTY PLAINS

PORTION-LOT-DP 10 808585

Construction (top)

Negative depths indicate Above Ground Level;H-Hole;P-Pipe;OD-Outside Diameter; ID-Inside Diameter;C-Cemented;SL-Slot Length;A-Aperture;GS-Grain Size;Q-Quantity

	PIPE- NO	COMPONENT- CODE	TVPF	FROM (metres)	TO (metres)	OD ID INTERVAL	DETAIL
1		Hole	Hole	0.00	5.30	125	Auger - Solid Flight
1	1	Casing	P.V.C.	0.00	5.30	60	Screwed; Seated on Bottom
1	1	Opening	Slots - Horizontal	2.30	5.30	60	PVC; SL: 3mm; A: .45mm
1		Annulus	Waterworn/Rounded	1.50	5.30		Graded; GS: 0- 2mm

NEDWIN

Water Bearing Zones (top)

no details

Drillers Log (top)

FROM TO THICKNESS DESC

GEO-MATERIAL COMMENT

0.00

1.50 1.50

FILL, CLAY BROWN PLASTIC

Groundwater Works Summary

For information on the meaning of fields please see Glossary Document Generated on Tuesday, September 16, 2014

Print Report

Works Details Site Details Form A Licensed Construction Water Bearing Zones Drillers Log

Work Requested -- GW110400

Works Details (top)

GROUNDWATER NUMBER GW110400

LIC-NUM 10BL160282

AUTHORISED-PURPOSES MONITORING BORE

INTENDED-PURPOSES MONITORING BORE

WORK-TYPE Well

WORK-STATUS

CONSTRUCTION-METHOD Auger - Solid Flight

OWNER-TYPE Private

COMMENCE-DATE

COMPLETION-DATE 1996-03-06

FINAL-DEPTH (metres) 5.40

DRILLED-DEPTH (metres) 5.40

CONTRACTOR-NAME

DRILLER-NAME

PROPERTY N/A

GWMA

GW-ZONE

STANDING-WATER-LEVEL

SALINITY

YIELD

Site Details (top)

REGION

10 - SYDNEY SOUTH COAST

RIVER-BASIN

AREA-DISTRICT

CMA-MAP

GRID-ZONE

SCALE

ELEVATION

ELEVATION-SOURCE

NORTHING

6255143.00

EASTING

315277.00

LATITUDE

33 49' 40"

LONGITUDE 151 0' 14"

GS-MAP

56 **AMG-ZONE**

COORD-SOURCE

REMARK

Form-A (top)

COUNTY CUMBERLAND

PARISH LIBERTY PLAINS

PORTION-LOT-DP 10//808585

Licensed (top)

COUNTY CUMBERLAND PARISH LIBERTY PLAINS

PORTION-LOT-DP 10 808585

Construction (top)

 $\label{lem:lem:pp:pipe} Negative depths indicate Above Ground Level; H-Hole; P-Pipe; OD-Outside Diameter; ID-Inside Diameter; C-Cemented; SL-Slot Length; A-Aperture; GS-Grain Size; Q-Quantity and the property of the prop$

HOLE- NO	PIPE- NO	COMPONENT- CODE	COMPONENT- TYPE	DEPTH- FROM (metres)	DEPTH- TO (metres)	OD ID INTERVAL	DETAIL
1		Hole	Hole	0.00	5.40	125	Auger - Solid Flight
1	1	Casing	P.V.C.	0.00	5.40	60	Screwed; Seated
1	1	Opening	Slots - Horizontal	2.40	5.40	60	PVC; SL: 3mm; A: .45mm
1		Annulus	Waterworn/Rounded	1.50	5.40		Graded; GS: 0- 2mm

Water Bearing Zones (top)

no details

Drillers Log (top)

FROM TO THICKNESS DESC **GEO-MATERIAL COMMENT** 0.00 0.80 0.80 FILL, CLAY, GREY, SANDY, GRAVELLY 0.80 4.30 3.50 FILL, CLAY, LT BROWN, SOFT, PLASTIC

4.30 5.40 1.10 CLAY, LT BROWN, PINK, SOFT SILT

Groundwater Works Summary

For information on the meaning of fields please see <u>Glossary</u> Document Generated on Tuesday, September 16, 2014

Print Report

Works Details Site Details Form A Licensed Construction Water Bearing Zones Drillers Log

Work Requested -- GW110401

Works Details (top)

GROUNDWATER NUMBER GW110401

LIC-NUM 10BL160282

AUTHORISED-PURPOSES MONITORING BORE

INTENDED-PURPOSES MONITORING BORE

INTENDED-PURPOSES MONITORING BORE

WORK-TYPE Well

WORK-STATUS

CONSTRUCTION-METHOD Auger - Solid Flight

OWNER-TYPE P

Private

COMMENCE-DATE

COMPLETION-DATE 2001-05-18

FINAL-DEPTH (metres) 7.00

DRILLED-DEPTH (metres) 7.00

CONTRACTOR-NAME

DRILLER-NAME

PROPERTY N/A

GWMA -

GW-ZONE -

STANDING-WATER-LEVEL

SALINITY

YIELD

Site Details (top)

REGION 10 - SYDNEY SOUTH COAST

RIVER-BASIN

AREA-DISTRICT

CMA-MAP

GRID-ZONE

SCALE

ELEVATION

ELEVATION-SOURCE

NORTHING 6255134.00

EASTING 315241.00

LATITUDE 33 49' 40"

LONGITUDE

151 0' 13"

GS-MAP

AMG-ZONE

56

COORD-SOURCE

REMARK

Form-A (top)

COUNTY

CUMBERLAND

PARISH

LIBERTY PLAINS

PORTION-LOT-DP 10//808585

Licensed (top)

COUNTY

CUMBERLAND

PARISH

LIBERTY PLAINS

PORTION-LOT-DP 10 808585

Construction (top)

Negative depths indicate Above Ground Level; H-Hole; P-Pipe; OD-Outside Diameter; ID-Inside Diameter; C-Cemented; SL-Slot Length; A-Aperture; GS-Grain Size; Q-Quantity

HOLE- NO	PIPE- NO	COMPONENT- CODE	COMPONENT- TYPE	DEPTH- FROM (metres)	DEPTH- TO (metres)	OD ID INTERVAL	DETAIL
1		Hole	Hole	0.00	7.00	100	Auger - Solid Flight
1	1	Casing	P.V.C.	-0.50	7.00	60	Screwed; Seated on Bottom
1	1	Opening	Slots - Horizontal	1.00	7.00	60	PVC; SL: 6mm; A: .45mm
1		Annulus	Waterworn/Rounded	0.50	7.00		Graded; GS: 0- 2mm

Water Bearing Zones (top)

no details

Drillers Log (top)

FROM TO THICKNESS DESC

GEO-MATERIAL COMMENT

0.00

0.85 0.85

FILL,LOOSE SAND/GRAVEL

Groundwater Works Summary

For information on the meaning of fields please see Glossary Document Generated on Tuesday, September 16, 2014

Print Report

Works Details Site Details Form A Licensed Construction Water Bearing Zones Drillers Log

Work Requested -- GW110402

Works Details (top)

GROUNDWATER NUMBER GW110402

LIC-NUM

10BL160282

AUTHORISED-PURPOSES

MONITORING BORE

INTENDED-PURPOSES

MONITORING BORE

WORK-TYPE

Well

WORK-STATUS

CONSTRUCTION-METHOD Auger - Solid Flight

OWNER-TYPE

Private

COMMENCE-DATE

COMPLETION-DATE

2001-05-18

FINAL-DEPTH (metres)

8.00

DRILLED-DEPTH (metres)

8.00

CONTRACTOR-NAME

DRILLER-NAME

PROPERTY

N/A

GWMA

GW-ZONE

STANDING-WATER-LEVEL

SALINITY

YIELD

Site Details (top)

REGION

10 - SYDNEY SOUTH COAST

RIVER-BASIN

AREA-DISTRICT

CMA-MAP

GRID-ZONE

SCALE

ELEVATION

ELEVATION-SOURCE

NORTHING

6255077.00

EASTING

315149.00

LATITUDE

33 49' 42"

LONGITUDE

151 0' 9"

GS-MAP

AMG-ZONE

56

COORD-SOURCE

REMARK

Form-A (top)

COUNTY

CUMBERLAND

PARISH

LIBERTY PLAINS

PORTION-LOT-DP 10//808585

Licensed (top)

COUNTY

CUMBERLAND

PARISH

LIBERTY PLAINS

PORTION-LOT-DP 10 808585

Construction (top)

Negative depths indicate Above Ground Level;H-Hole;P-Pipe;OD-Outside Diameter; ID-Inside Diameter;C-Cemented;SL-Slot Length;A-Aperture;GS-Grain Size;Q-Quantity

HOLE- NO	PIPE- NO	COMPONENT-CODE	COMPONENT- TYPE	DEPTH- FROM (metres)	DEPTH- TO (metres)	OD ID INTERVAL	DETAIL
1		Hole	Hole	0.00	8.00	100	Auger - Solid Flight
1	1	Casing	P.V.C.	-0.50	8.00	60	Screwed; Seated on Bottom
1	1	Opening	Slots - Horizontal	2.00	8.00	60	PVC; SL: 6mm; A: .45mm
1		Annulus	Waterworn/Rounded	0.50	8.00		Graded; GS: 0- 2mm

Water Bearing Zones (top)

no details

Drillers Log (top)

FROM TO THICKNESS DESC

GEO-MATERIAL COMMENT

0.00

0.85 0.85

FILL.LOOSE SAND, W/GRAVEL

Groundwater Works Summary

For information on the meaning of fields please see Glossary Document Generated on Tuesday, September 16, 2014

Print Report

Works Details Site Details Form A Licensed Construction Water Bearing Zones Drillers Log

Work Requested -- GW110403

Works Details (top)

GROUNDWATER NUMBER GW110403

LIC-NUM 10BL160282

AUTHORISED-PURPOSES MONITORING BORE INTENDED-PURPOSES MONITORING BORE

WORK-TYPE Well

WORK-STATUS

CONSTRUCTION-METHOD Auger - Solid Flight

OWNER-TYPE Private

COMMENCE-DATE

COMPLETION-DATE 2001-05-18

FINAL-DEPTH (metres) 9.00 9.00 **DRILLED-DEPTH** (metres)

CONTRACTOR-NAME

DRILLER-NAME

PROPERTY N/A

GWMA

GW-ZONE

STANDING-WATER-LEVEL

SALINITY

YIELD

Site Details (top)

REGION 10 - SYDNEY SOUTH COAST

RIVER-BASIN

AREA-DISTRICT

CMA-MAP

GRID-ZONE

SCALE

ELEVATION

ELEVATION-SOURCE

NORTHING 6255036.00 **EASTING** 315067.00 33 49' 43" LATITUDE

LONGITUDE

151 0' 6"

GS-MAP

AMG-ZONE

56

COORD-SOURCE

REMARK

Form-A (top)

COUNTY

CUMBERLAND

PARISH

LIBERTY PLAINS

PORTION-LOT-DP 10//808585

Licensed (top)

COUNTY

CUMBERLAND

PARISH

LIBERTY PLAINS

PORTION-LOT-DP 10 808585

Construction (top)

Negative depths indicate Above Ground Level; H-Hole; P-Pipe; OD-Outside Diameter; ID-Inside Diameter; C-Cemented; SL-Slot Length; A-Aperture; GS-Grain Size; Q-Quantity

HOLE- NO	PIPE- NO	COMPONENT- CODE	COMPONENT- TYPE	DEPTH- FROM (metres)	DEPTH- TO (metres)	OD ID INTERVAL	DETAIL
1		Hole	Hole	0.00	9.00	100	Auger - Solid Flight
1	1	Casing	P.V.C.	-0.50	9.00	60	Screwed; Seated on Bottom
1	1	Opening	Slots - Horizontal	3.00	9.00	60	PVC; Sawn; SL: 6mm; A: .45mm
1		Annulus	Waterworn/Rounded	0.50	9.00		Graded; GS: 0- 2mm

Water Bearing Zones (top)

no details

Drillers Log (top)

FROM TO THICKNESS DESC

GEO-MATERIAL COMMENT

0.00

0.10 0.10

TOPSOIL

Groundwater Works Summary

For information on the meaning of fields please see <u>Glossary</u> Document Generated on Tuesday, September 16, 2014

Print Report

Works Details Site Details Form A Licensed Construction Water Bearing Zones Drillers Log

Work Requested -- GW110404

Works Details (top)

GROUNDWATER NUMBER GW110404

LIC-NUM

10BL160282

AUTHORISED-PURPOSES

MONITORING BORE

INTENDED-PURPOSES

MONITORING BORE

WORK-TYPE

Well

WORK-STATUS

CONSTRUCTION-METHOD Auger - Solid Flight

OWNER-TYPE

Private

COMMENCE-DATE

COMPLETION-DATE

2001-05-18

FINAL-DEPTH (metres)

9.00

DRILLED-DEPTH (metres)

9.00

CONTRACTOR-NAME

DRILLER-NAME

PROPERTY

N/A

GWMA

_

GW-ZONE

.

STANDING-WATER-LEVEL

SALINITY

YIELD

Site Details (top)

REGION

10 - SYDNEY SOUTH COAST

RIVER-BASIN

AREA-DISTRICT

CMA-MAP

GRID-ZONE

SCALE

ELEVATION

ELEVATION-SOURCE

NORTHING

6254993.00

EASTING

315010.00

LATITUDE

33 49' 45"

LONGITUDE

151 0' 3"

GS-MAP

AMG-ZONE

56

COORD-SOURCE

REMARK

Form-A (top)

COUNTY

CUMBERLAND

PARISH

LIBERTY PLAINS

PORTION-LOT-DP 10//808585

Licensed (top)

COUNTY

CUMBERLAND

PARISH

LIBERTY PLAINS

PORTION-LOT-DP 10 808585

Construction (top)

Negative depths indicate Above Ground Level;H-Hole;P-Pipe;OD-Outside Diameter; ID-Inside Diameter;C-Cemented;SL-Slot Length;A-Aperture;GS-Grain Size;Q-Quantity

HOLE- NO	PIPE- NO	COMPONENT- CODE	COMPONENT- TYPE	DEPTH- FROM (metres)	DEPTH- TO (metres)	OD ID INTERVAL	DETAIL
1		Hole	Hole	0.00	9.00	100	Auger - Solid Flight
1	1	Casing	P.V.C.	-0.50	9.00	60	Screwed; Seated on Bottom
1	1	Opening	Slots - Horizontal	3.00	9.00	60	PVC; Sawn; SL: 6mm; A: .45mm
1		Annulus	Waterworn/Rounded	0.50	9.00		Graded; GS: 0- 2mm

Water Bearing Zones (top)

no details

Drillers Log (top)

FROM TO THICKNESS DESC

GEO-MATERIAL COMMENT

0.00

0.90 0.90

FILL, CLAYEY SAND, GRAVEL

Groundwater Works Summary

For information on the meaning of fields please see <u>Glossary</u> Document Generated on Tuesday, September 16, 2014

Print Report

Works Details Site Details Form A Licensed Construction Water Bearing Zones Drillers Log

Work Requested -- GW111322

Works Details (top)

GROUNDWATER NUMBER GW111322

LIC-NUM 10BL601807

AUTHORISED-PURPOSES MONITORING BORE

INTENDED-PURPOSES MONITORING BORE

WORK-TYPE Bore

WORK-STATUS Equipped - bore used for obs

CONSTRUCTION-METHOD (Unknown)

OWNER-TYPE Private

COMMENCE-DATE

COMPLETION-DATE 2007-05-25

FINAL-DEPTH (metres) 3.60

DRILLED-DEPTH (metres) 3.60

CONTRACTOR-NAME

DRILLER-NAME

PROPERTY MOBILE OIL AUSTRALIA PTY LTD

GWMA -

GW-ZONE -

STANDING-WATER-LEVEL

SALINITY

YIELD

Site Details (top)

REGION

10 - SYDNEY SOUTH COAST

RIVER-BASIN

AREA-DISTRICT

CMA-MAP

GRID-ZONE

SCALE

ELEVATION

ELEVATION-SOURCE

NORTHING

6254859.00

EASTING

315874.00

LATITUDE

33 49' 50"

LONGITUDE

151 0' 37"

GS-MAP

AMG-ZONE

56

COORD-SOURCE

REMARK

Form-A (top)

COUNTY

CUMBERLAND

PARISH

LIBERTY PLAINS

PORTION-LOT-DP 21//1110662

Licensed (top)

COUNTY

CUMBERLAND

PARISH

LIBERTY PLAINS

PORTION-LOT-DP 1 805084

Construction (top)

Negative depths indicate Above Ground Level; H-Hole; P-Pipe; OD-Outside Diameter; ID-Inside Diameter; C-Cemented; SL-Slot Length; A-Aperture; GS-Grain Size; Q-Quantity

HOLE- NO	PIPE- NO	COMPONENT- CODE	COMPONENT- TYPE	DEPTH- FROM (metres)	DEPTH-TO (metres)	OD (mm)	ID (mm)	INTERVAL	DETAIL
1		Hole	Hole	0.00	3.60	125			

Water Bearing Zones (top)

no details

Drillers Log (top)

FROM T	TO THICKNESS	DESC	GEO- MATERIAL	COMMENT
0.00	.30 0.30	TOPSOIL,GRAVELLY SILTY SAND		
0.30 2	.20 1.90	FILL, SILTY CLAY, MEDIUM DENSITY		
2.20 3	.50 1.30	SAND,MEDIUM GRAIN,GREY,SOFT		
3.50 3.	60 0 10	CLAY,LOW TO MODERATE PLASTICITY,GREY,SHALE		

Warning To Clients: This raw data has been supplied to the Department of Infrastructure, Planning and Natural Resources (DIPNR) by drillers, licensees and other sources. The DIPNR does not verify the accuracy of this data. The data is presented for use by you at your own risk. You should consider verifying this data before relying on it. Professional hydrogeological advice should be sought in interpreting and using this data.

Groundwater Works Summary

For information on the meaning of fields please see Glossary Document Generated on Tuesday, September 16, 2014

Print Report

Works Details Site Details Form A Licensed Construction Water Bearing Zones Drillers Log

Work Requested -- GW111323

Works Details (top)

GROUNDWATER NUMBER GW111323

LIC-NUM

10BL601807

AUTHORISED-PURPOSES

MONITORING BORE

INTENDED-PURPOSES

MONITORING BORE

WORK-TYPE

Bore

WORK-STATUS

Equipped - bore used for obs

CONSTRUCTION-METHOD (Unknown)

OWNER-TYPE

Private

COMMENCE-DATE

COMPLETION-DATE

2007-05-25

FINAL-DEPTH (metres)

4.10

DRILLED-DEPTH (metres)

4.10

CONTRACTOR-NAME

DRILLER-NAME

PROPERTY

MOBILE OIL AUSTRALIA PTY LTD

GWMA

GW-ZONE

STANDING-WATER-LEVEL

SALINITY

YIELD

Site Details (top)

REGION

10 - SYDNEY SOUTH COAST

RIVER-BASIN

AREA-DISTRICT

CMA-MAP

GRID-ZONE

SCALE

ELEVATION

ELEVATION-SOURCE

NORTHING

6254883.00

EASTING

315887.00

LATITUDE

33 49' 49"

LONGITUDE

151 0' 37"

GS-MAP

AMG-ZONE

56

COORD-SOURCE

REMARK

Form-A (top)

COUNTY

CUMBERLAND

PARISH

LIBERTY PLAINS

PORTION-LOT-DP 21//1110662

Licensed (top)

COUNTY

CUMBERLAND

PARISH

LIBERTY PLAINS

PORTION-LOT-DP 1 805084

Construction (top)

Negative depths indicate Above Ground Level; H-Hole; P-Pipe; OD-Outside Diameter; ID-Inside Diameter; C-Cemented; SL-Slot Length; A-Aperture; GS-Grain Size; Q-Quantity

HOLE- NO	PIPE- NO	COMPONENT- CODE	COMPONENT- TYPE	DEPTH- FROM (metres)	DEPTH-TO (metres)	OD (mm)	ID (mm)	INTERVAL 1	DETAIL
1		Hole	Hole	0.00	4.10	125			

Water Bearing Zones (top)

no details

Drillers Log (top)

FRON	1 TO THIC	KNESS DESC	GEO-MATERIAL COMMENT
0.00	0.30 0.30	TOPSOIL, SILTY SAND, FINE GRAIN	
0.30	2.50 2.20	FILL,SANDY CLAY,RED BROWN,GREY MOTTLING	
2.50	4.10 1.60	SHALE, WEATHERED, STIFF TO HARD, SO	OME CLAY

Warning To Clients: This raw data has been supplied to the Department of Infrastructure, Planning and Natural Resources (DIPNR) by drillers, licensees and other sources. The DIPNR does not verify the accuracy of this data. The data is presented for use by you at your own risk. You should consider verifying this data before relying on it. Professional hydrogeological advice should be sought in interpreting and using this data. 9/16/2014 Feature info

Groundwater Works Summary

For information on the meaning of fields please see <u>Glossary</u> Document Generated on Tuesday, September 16, 2014

Print Report

Works Details Site Details Form A Licensed Construction Water Bearing Zones Drillers Log

Work Requested -- GW111324

Works Details (top)

GROUNDWATER NUMBER GW111324

LIC-NUM 10BL601807

AUTHORISED-PURPOSES MONITORING BORE INTENDED-PURPOSES MONITORING BORE

WORK-TYPE Bore

WORK-STATUS Equipped - bore used for obs

CONSTRUCTION-METHOD (Unknown)

OWNER-TYPE Private

COMMENCE-DATE

COMPLETION-DATE 2007-05-25

FINAL-DEPTH (metres) 8.10

DRILLED-DEPTH (metres) 8.10

CONTRACTOR-NAME

DRILLER-NAME

PROPERTY MOBILE OIL AUSTRALIA PTY LTD

GWMA -GW-ZONE -

STANDING-WATER-LEVEL

SALINITY YIELD

Site Details (top)

REGION 10 - SYDNEY SOUTH COAST

RIVER-BASIN

AREA-DISTRICT

CMA-MAP

GRID-ZONE

SCALE

ELEVATION

ELEVATION-SOURCE

NORTHING 6254886.00 EASTING 315863.00 LATITUDE 33 49' 49" **LONGITUDE**

151 0' 37"

GS-MAP

AMG-ZONE

56

COORD-SOURCE

REMARK

Form-A (top)

COUNTY

CUMBERLAND

PARISH

LIBERTY PLAINS

PORTION-LOT-DP 20//1110662

Licensed (top)

COUNTY

CUMBERLAND

PARISH

LIBERTY PLAINS

PORTION-LOT-DP 1 805084

Construction (top)

Negative depths indicate Above Ground Level; H-Hole; P-Pipe; OD-Outside Diameter; ID-Inside Diameter; C-Cemented; SL-Slot Length; A-Aperture; GS-Grain Size; Q-Quantity

HOLE- NO	PIPE- NO	COMPONENT- CODE	COMPONENT- TYPE	DEPTH- FROM (metres)	DEPTH-TO (metres)		ID (mm)	INTERVAL	DETAIL
1		Hole	Hole	0.00	8.10	125			

Water Bearing Zones (top)

no details

Drillers Log (top)

FROM	ТО	THICKNESS	DESC	GEO- MATERIAL	COMMENT
0.00	0.30	0.30	TOPSOIL, SILTY SAND, FINE GRAIN, BROWN		
0.30	5.50	5.20	FILL.GRAVELLY CLAY,MODERATE PLASTICITY,RED BROWN		
5.50	8.10	2.60	SHALE,DARK GREY,HARD,UNIFORM,WET		

Warning To Clients: This raw data has been supplied to the Department of Infrastructure, Planning and Natural Resources (DIPNR) by drillers, licensees and other sources. The DIPNR does not verify the accuracy of this data. The data is presented for use by you at your own risk. You should consider verifying this data before relying on it. Professional hydrogeological advice should be sought in interpreting and using this data.

9/16/2014 Feature info

Groundwater Works Summary

For information on the meaning of fields please see Glossary Document Generated on Tuesday, September 16, 2014

Print Report

Works Details Site Details Form A Licensed Construction Water Bearing Zones Drillers Log

Work Requested -- GW114345

Works Details (top)

GROUNDWATER NUMBER GW114345

LIC-NUM 10BL605004

AUTHORISED-PURPOSES MONITORING BORE

INTENDED-PURPOSES MONITORING BORE

WORK-TYPE Bore

WORK-STATUS Equipped - bore used for obs

CONSTRUCTION-METHOD (Unknown)

OWNER-TYPE Private

COMMENCE-DATE

COMPLETION-DATE 2011-10-19

FINAL-DEPTH (metres) 6.00

6.00 **DRILLED-DEPTH** (metres)

CONTRACTOR-NAME

DRILLER-NAME

PROPERTY ARISE HOLDINGS PTY LTD

GWMA

GW-ZONE

STANDING-WATER-LEVEL 5.50

SALINITY

YIELD

Site Details (top)

REGION 10 - SYDNEY SOUTH COAST

RIVER-BASIN

AREA-DISTRICT

CMA-MAP

GRID-ZONE

SCALE

ELEVATION

ELEVATION-SOURCE

NORTHING

6254064.00

EASTING 315706.00

LATITUDE 33 50' 15" **LONGITUDE**

151 0' 30"

GS-MAP

AMG-ZONE

56

COORD-SOURCE

REMARK

Form-A (top)

no details

Licensed (top)

COUNTY

CUMBERLAND

PARISH

LIBERTY PLAINS

PORTION-LOT-DP 13 277

Construction (top)

Negative depths indicate Above Ground Level; H-Hole; P-Pipe; OD-Outside Diameter; ID-Inside Diameter; C-Cemented; SL-Slot Length; A-Aperture; GS-Grain Size; Q-Quantity

HOLE- NO	PIPE- NO	COMPONENT- CODE	COMPONENT- TYPE	DEPTH- FROM (metres)	DEPTH- TO (metres)	OD (mm)	ID (mm)	INTERVAL	DETAIL
1		Hole	Hole	0.00	6.00	120			
1	1	Casing	PVC Class 18	0.00	3.00	50	44		Screwed; Seated on Bottom; End cap
1	1	Opening	Slots - Horizontal	3.00	6.00	50			PVC Class 18; Casing - Machine Slotted; SL: 20mm; A: .5mm; Screwed
1		Annulus	Bentonite/Grout	1.50	2.00				
1		Annulus	Waterworn/Rounded	2.00	6.00				Graded; GS: 1-2mm

Water Bearing Zones (top)

FROM- DEPTH (metres)	TO- DEPTH (metres)	THICKNESS (metres)	ROCK- CAT- DESC	S- W- L	D-	TEST-HOLE- YIELD DEPTH (metres)	DURATION SALINITY
5.50	6.00	0.50		5.50			

Drillers Log (top)

FROM TO THICKNESS DESC

GEO-MATERIAL COMMENT

0.00

0.50 0.50

SHALE GRAVELS

9/16/2014 Feature info

Groundwater Works Summary

For information on the meaning of fields please see Glossary Document Generated on Tuesday, September 16, 2014

Print Report

Works Details Site Details Form A Licensed Construction Water Bearing Zones Drillers Log

Work Requested -- GW114346

Works Details (top)

GROUNDWATER NUMBER GW114346

LIC-NUM

10BL605004

AUTHORISED-PURPOSES

MONITORING BORE

INTENDED-PURPOSES

MONITORING BORE

WORK-TYPE

Bore

WORK-STATUS

Equipped - bore used for obs

CONSTRUCTION-METHOD (Unknown)

OWNER-TYPE

Private

COMMENCE-DATE

COMPLETION-DATE

2011-10-19

FINAL-DEPTH (metres)

6.00

DRILLED-DEPTH (metres)

6.00

CONTRACTOR-NAME

DRILLER-NAME

PROPERTY

ARISE HOLDINGS PTY LTD

GWMA

GW-ZONE

STANDING-WATER-LEVEL 5.00

SALINITY

YIELD

Site Details (top)

REGION

10 - SYDNEY SOUTH COAST

RIVER-BASIN

AREA-DISTRICT

CMA-MAP

GRID-ZONE

SCALE

ELEVATION

ELEVATION-SOURCE

NORTHING

6254074.00

EASTING

315711.00

LATITUDE

33 50' 15"

LONGITUDE

151 0' 30"

GS-MAP

AMG-ZONE

56

COORD-SOURCE

REMARK

Form-A (top)

COUNTY

CUMBERLAND

PARISH

LIBERTY PLAINS

PORTION-LOT-DP //88263

Licensed (top)

COUNTY

CUMBERLAND

PARISH

LIBERTY PLAINS

PORTION-LOT-DP 13 277

Construction (top)

Negative depths indicate Above Ground Level;H-Hole;P-Pipe;OD-Outside Diameter; ID-Inside Diameter;C-Cemented;SL-Slot Length;A-Aperture;GS-Grain Size;Q-Quantity

HOLE- NO	· PIPE- NO	COMPONENT- CODE	COMPONENT- TYPE	DEPTH- FROM (metres)	DEPTH- TO (metres)	OD	ID (mm)	INTERVAL	DETAIL
1		Hole	Hole	0.00	6.00	120			(Unknown)
1	1	Casing	PVC Class 18	0.00	3.00	50	49.4		Screwed; Seated on Bottom; End cap
1	1	Opening	Slots - Horizontal	3.00	6.00	50			PVC Class 18; Casing - Machine Slotted; SL: 20mm; A: .5mm; Screwed
1		Annulus	Bentonite/Grout	2.00	2.50				
1		Annulus	Waterworn/Rounded	3.00	6.00				Graded; GS: 1-2mm

Water Bearing Zones (top)

FROM- DEPTH (metres)	TO- DEPTH (metres)	THICKNESS (metres)	ROCK- CAT- DESC	S- W- L	D-	TEST-HOLE- DEPTH (metres)	DURATION SALINITY
5.00	6.00	1.00		5.00	ı		

9/16/2014 Feature info

Groundwater Works Summary

For information on the meaning of fields please see <u>Glossary</u> Document Generated on Tuesday, September 16, 2014

Print Report

Works Details Site Details Form A Licensed Construction Water Bearing Zones Drillers Log

Work Requested -- GW114347

Works Details (top)

GROUNDWATER NUMBER GW114347

LIC-NUM

10BL605004

AUTHORISED-PURPOSES

MONITORING BORE

INTENDED-PURPOSES

MONITORING BORE

WORK-TYPE

Bore

WORK-STATUS

Equipped - bore used for obs

CONSTRUCTION-METHOD (Unknown)

OWNER-TYPE

Private

COMMENCE-DATE

COMPLETION-DATE

2011-10-19

FINAL-DEPTH (metres)

5.90

DRILLED-DEPTH (metres)

5.90

CONTRACTOR-NAME

DRILLER-NAME

PROPERTY

ARISE HOLDINGS PTY LTD

GWMA

•

GW-ZONE

_

STANDING-WATER-LEVEL 5.50

SALINITY

YIELD

Site Details (top)

REGION

10 - SYDNEY SOUTH COAST

RIVER-BASIN

AREA-DISTRICT

CMA-MAP

GRID-ZONE

SCALE

ELEVATION

ELEVATION-SOURCE

NORTHING

6254074.00

EASTING

315716.00

LATITUDE

33 50' 15"

LONGITUDE

151 0' 30"

GS-MAP

AMG-ZONE

56

COORD-SOURCE

REMARK

Form-A (top)

COUNTY

CUMBERLAND

PARISH

LIBERTY PLAINS

PORTION-LOT-DP //88263

Licensed (top)

COUNTY

CUMBERLAND

PARISH

LIBERTY PLAINS

PORTION-LOT-DP 13 277

Construction (top)

Negative depths indicate Above Ground Level; H-Hole; P-Pipe; OD-Outside Diameter; ID-Inside Diameter; C-Cemented; SL-Slot Length; A-Aperture; GS-Grain Size; Q-Quantity

HOLE- NO	PIPE- NO	COMPONENT- CODE	COMPONENT- TYPE	DEPTH- FROM (metres)	DEPTH- TO (metres)	OD	ID (mm)	INTERVAL	DETAIL
1		Hole	Hole	0.00	5.90	120			(Unknown)
1	1	Casing	PVC Class 18	0.00	3.00	50	44		Screwed; Seated on Bottom; End cap
1	1	Opening	Slots	3.00	6.00	50	44		PVC Class 18; Casing - Machine Slotted; SL: 20mm; A: 4mm; Screwed
1		Annulus	Waterworn/Rounded	1.50	6.00	50	50		Graded; GS: 1-2mm; Q: 5m ³

Water Bearing Zones (top)

FROM- DEPTH (metres)	TO- DEPTH (metres)	THICKNESS (metres)	ROCK- CAT- DESC	S- W- L		TEST-HOLE- YIELD DEPTH (metres)	DURATION SALINITY
5.50	6.00	0.50		5.50)		

Drillers Log (top)

9/16/2014 Feature info

Groundwater Works Summary

For information on the meaning of fields please see Glossary Document Generated on Tuesday, September 16, 2014

Print Report

Works Details Site Details Form A Licensed Construction Water Bearing Zones Drillers Log

Work Requested -- GW114348

Works Details (top)

GROUNDWATER NUMBER GW114348

LIC-NUM 10BL605004

AUTHORISED-PURPOSES MONITORING BORE

INTENDED-PURPOSES MONITORING BORE

WORK-TYPE Bore

WORK-STATUS Equipped - bore used for obs

CONSTRUCTION-METHOD (Unknown)

OWNER-TYPE Private

COMMENCE-DATE

COMPLETION-DATE 2011-10-19

FINAL-DEPTH (metres) 6.80 **DRILLED-DEPTH** (metres) 6.80

CONTRACTOR-NAME

DRILLER-NAME

PROPERTY ARISE HOLDINGS PTY LTD

GWMA GW-ZONE

STANDING-WATER-LEVEL 5.50

SALINITY YIELD

Site Details (top)

REGION 10 - SYDNEY SOUTH COAST

RIVER-BASIN

AREA-DISTRICT

CMA-MAP

GRID-ZONE

SCALE

ELEVATION

ELEVATION-SOURCE

NORTHING 6254050.00

EASTING 315727.00

33 50' 16" LATITUDE

LONGITUDE

151 0' 31"

GS-MAP

AMG-ZONE

56

COORD-SOURCE

REMARK

Form-A (top)

COUNTY

CUMBERLAND

PARISH

LIBERTY PLAINS

PORTION-LOT-DP //88263

Licensed (top)

COUNTY

CUMBERLAND

PARISH

LIBERTY PLAINS

PORTION-LOT-DP 13 277

Construction (top)

Negative depths indicate Above Ground Level; H-Hole; P-Pipe; OD-Outside Diameter; ID-Inside Diameter; C-Cemented; SL-Slot Length; A-Aperture; GS-Grain Size; Q-Quantity

	PIPE- NO	COMPONENT- CODE	COMPONENT- TYPE	DEPTH- FROM (metres)	DEPTH- TO (metres)	OD (mm)	ID (mm)	INTERVAL	DETAIL
1		Hole	Hole	0.00	6.80	120			
1	1	Casing	PVC Class 18	0.00	3.00	50	44		Screwed; Seated on Bottom; End cap
1	1	Casing	PVC Class 18	6.00	6.80	50	44		Screwed; Seated on Bottom; End cap
1	1	Opening	Slots - Horizontal	3.00	6.00	50			PVC Class 18; Casing - Machine Slotted; SL: 20mm; A: .5mm; Screwed
1		Annulus	Bentonite/Grout	1.80	2.30				
1		Annulus	Waterworn/Rounded	2.30	6.80				Graded; GS: 1-2mm

Water Bearing Zones (top)

FROM-	TO-	THICKNESS	ROCK-	S-	D-	TEST-HOLE-	
DEPTH	DEPTH	(metres)	CAT-	W-	D-	YIELD DEPTH	DURATION SALINITY
(metres)	(metres)	(11111111)	DESC	\mathbf{L}	L		



Appendix B: Site History Information



Land Title Records



ADVANCE LEGAL SEARCHERS PTY LTD

(ACN 147 943 842) ABN 82 147 943 842

P.O. Box 149

Yagoona NSW 2199

Telephone:

+612 9644 1679

Mobile:

0412 169 809

Facsimile:

+612 8076 3026

Email: alsearch@optusnet.com.au

28th August, 2014

ENVIRONMENTAL INVESTIGATION SERVICES

PO BOX 976,

NORTH RYDE BC NSW 1670

Attention: Para Bokalawela,

RE:

Parramatta Road, Granville Job No. E27710KG

Current Limited Search

REGISTERED PROPRIETOR:

BERACI PTY LIMITED

(ALL 9 LOTS)

Lot	Date Acquired	Transfer Document No.
1/615141	1999	5566623
1/504298	1999	5566624
2/89526	1999	5566624
1/79102	1999	5566624
1/79624	1999	5566624
1/89526	2001	8102159
1/81084	2001	8102158
A/160406	2002	8741837
58/869379	1999	5566624

ALL LOTS WERE ACQUIRED PRIOR TO PREVIOUS SEARCH BY DEPARTMENT OF LANDS IN 2004

Cadastral Records Enquiry Report

Ref: EIS - Granville

Land & Property
Information

Requested Parcel: Lot A DP 160406

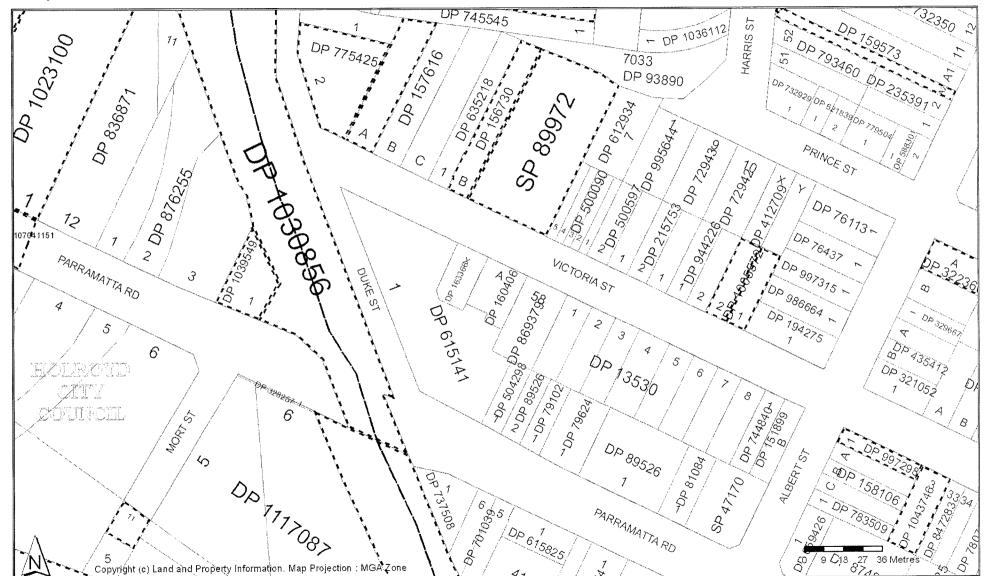
Identified Parcel: Lot A DP 160406

Locality: GRANVILLE

LGA: PARRAMATTA

Parish: ST JOHN

County: CUMBERLAND







Advance Legal Searchers Pty Ltd hereby certifies that the information contained in this document has been provided electronically by the Registrar General in accordance with Section 96B(2) of the Real Property Act.

Information provided through Tri-Search an approved LPINSW Information Broker

LAND AND PROPERTY INFORMATION NEW SOUTH WALES - TITLE SEARCH _____

FOLIO: 1/615141

EDITION NO DATE

4 15/11/2005

TAND

LOT 1 IN DEPOSITED PLAN 615141

AT GRANVILLE

LOCAL GOVERNMENT AREA PARRAMATTA

PARISH OF ST JOHN COUNTY OF CUMBERLAND

TITLE DIAGRAM DP615141

FIRST SCHEDULE _____

BERACI PTY LIMITED

(T 5566623)

SECOND SCHEDULE (5 NOTIFICATIONS)

RESERVATIONS AND CONDITIONS IN THE CROWN GRANT(S) 1

- BK 2052 NO 311 LAND EXCLUDES MINERALS AFFECTING THE LAND SHOWN SO 2 BURDENED IN TITLE DIAGRAM
- DP869379 RIGHT OF CARRIAGEWAY 3.515 WIDE APPURTENANT TO THE 3 LAND ABOVE DESCRIBED
- AB913270 MORTGAGE TO NATIONAL AUSTRALIA BANK LIMITED 4
- AI836216 CAVEAT BY JANPEC PTY LTD 5

NOTATIONS

UNREGISTERED DEALINGS: NIL

*** END OF SEARCH ***

EIS - Granville

PRINTED ON 27/8/2014





Advance Legal Searchers Pty Ltd hereby certifies that the information contained in this document has been provided electronically by the Registrar General.

Information provided through Tri-Search an approved LPINSW Information Broker

LAND AND PROPERTY INFORMATION NEW SOUTH WALES - HISTORICAL SEARCH

SEARCH DATE

27/8/2014 2:36PM

FOLIO: 1/615141

First Title(s): SEE PRIOR TITLE(S)
Prior Title(s): VOL 14946 FOL 103

Recorded	Number	Type of Instrument	C.T. Issue
28/3/1988		TITLE AUTOMATION PROJECT	LOT RECORDED FOLIO NOT CREATED
20/9/1988		CONVERTED TO COMPUTER FOLIO	FOLIO CREATED CT NOT ISSUED
4/4/1989 4/4/1989	Y271464 Y271465	DISCHARGE OF MORTGAGE DISCHARGE OF MORTGAGE	EDITION 1
31/1/1990	Y797817	CAVEAT	
26/4/1990	Y956577	WITHDRAWAL OF CAVEAT	
14/8/1997	DP869379	DEPOSITED PLAN	EDITION 2
3/2/1999 3/2/1999	5566623 5566625	TRANSFER ~~ MORTGAGE	EDITION 3
15/11/2005 15/11/2005	AB913268 AB913270	DISCHARGE OF MORTGAGE MORTGAGE	EDITION 4
10/8/2011	AG343875	REQUEST	
22/4/2014	AI506049	REQUEST	
22/8/2014	AI836216	CAVEAT	

*** END OF SEARCH ***

EIS - Granville

PRINTED ON 27/8/2014

	R095189 /Doc:DL 5566623 EIS - Granville /Src:T Fcm: 97-01T Licence: 026CN/0526/96	/Rev:06-Feb-1999 /s	TRANSFER New South Wales Real Property Act 1900	5566623A
	Instructions for filling out this form are available from the Land Titles Office		Revenue use only	
		#5"00	8202\02 Elvu Dul	121538 8211 Of tO5te
(A)	LAND TRANSFERRED Show no more than 20 title. If appropriate, specify the share or part transferred.	s. Folio Identifier	1/615141	
(B)	LODGED BY	LTO Box	LEVE	ABBOTT TOUT SOLICITORS L 42 MLC CENTRE RTIN PLACE, SYDNEY 29 TEL: 334-8555
(C) (D)	TRANSFEROR CO acknowledges receipt of the and as regards the land specific accumbrances (if applicable).	te consideration of \$30 ecified above transfers	PTY LIMITED (ACN 000 0,000.00	561 740)
(E) (F)	TRANSFEREE T TS (\$713 LC)	BERACI PTY	LIMITED (ACN 003 552 3	
(G)	TW (Sherif	f) TENANCY:		
(H)	We certify this dealing cor Signed in my presence by The Comme Corsor, Ho Was Signature in He I'd Name of Witness (E	the transferor who is p on Parl blings) Ptg. of Witness Frix rener of	ersonally known to me.	Director
	Address o	f Witness	T.	Signature of Transfeor
	Signed in my presence by	the transferee who is p	ersonally known to me.	Secretary.
	Signature of	of Witness		HQQQ0
	Name of Witness (E	BLOCK LETTERS)		Signature of Louis Wehbe Solicitor for Transferee
	Address o	f Witness		l on the transferee's behalf by a solicitor or licensed acer, show the signatory's full name in block letters.
			Page 1 of 1	CHECKED BY (LTO use)





Advance Legal Searchers Pty Ltd hereby certifies that the information contained in this document has been provided electronically by the Registrar General in accordance with Section 96B(2) of the Real Property Act.

Information provided through Tri-Search an approved LPINSW Information Broker

LAND AND PROPERTY INFORMATION NEW SOUTH WALES - TITLE SEARCH

FOLIO: 1/504298

_ _ _ _ _

SEARCH DATE TIME EDITION NO DATE

27/8/2014 2:39 PM 5 15/11/2005

LAND

LOT 1 IN DEPOSITED PLAN 504298

AT GRANVILLE LOCAL GOVERNMENT AREA PARRAMATTA

PARISH OF ST JOHN COUNTY OF CUMBERLAND

TITLE DIAGRAM DP504298

FIRST SCHEDULE

BERACI PTY LIMITED

(T 5566624)

SECOND SCHEDULE (3 NOTIFICATIONS)

1 RESERVATIONS AND CONDITIONS IN THE CROWN GRANT(S)

2 AB913269 MORTGAGE TO NATIONAL AUSTRALIA BANK LIMITED

* 3 AI836216 CAVEAT BY JANPEC PTY LTD

NOTATIONS

UNREGISTERED DEALINGS: NIL

*** END OF SEARCH ***

EIS - Granville

PRINTED ON 27/8/2014





Advance Legal Searchers Pty Ltd hereby certifies that the information contained in this document has been provided electronically by the Registrar General.

Information provided through Tri-Search an approved LPINSW Information Broker

LAND AND PROPERTY INFORMATION NEW SOUTH WALES - HISTORICAL SEARCH

SEARCH DATE

27/8/2014 2:40PM

FOLIO: 1/504298

First Title(s): SEE PRIOR TITLE(S)
Prior Title(s): VOL 10086 FOL 121

Recorded	Number	Type of Instrument	C.T. Issue
28/3/1988		TITLE AUTOMATION PROJECT	LOT RECORDED FOLIO NOT CREATED
23/6/1988		CONVERTED TO COMPUTER FOLIO	FOLIO CREATED CT NOT ISSUED
11/4/1989	Y271457	DISCHARGE OF MORTGAGE	EDITION 1
25/11/1992	E928140	LEASE	EDITION 2
3/2/1999 3/2/1999	5566624 5566625	TRANSFER	EDITION 3
8/3/1999	5657202	DEPARTMENTAL DEALING	EDITION 4
15/11/2005 15/11/2005	AB913268 AB913269	DISCHARGE OF MORTGAGE MORTGAGE	EDITION 5
22/8/2014	AI836216	CAVEAT	

*** END OF SEARCH ***

EIS - Granville

PRINTED ON 27/8/2014

	Forme 97-01T Licence: 026CN		3	TRANSFER New South Wales Real Property Act 1900	
	Instructions for fi this form are ava- from the Land Ti	ilable	Office of State Re	venue use only	
				00°Z\$ ALFICE	121298 7210 04 402447919703
.)	LAND TRANSFI Show no more tha If appropriate, spe share or part trans	n 20 titles. cify the	Folio Identifiers 1	/79624, 2/89526, 1/50425	98, 1/79102 and 58/869379
)	LODGED BY		bic	SO LEVEL 4	BOTT TOUT DLICITORS 12 MLC CENTRE IN-PLACE, SYDNEY TEL: 334-8555
2)	TRANSFEROR	BONDS	FURNISHINGS PT	TY LIMITED (ACN 000	386 691)
))	acknowledges rec	eipt of the cor	nsideration of \$1,425	5,000.00	
	and as regards the	e land specifie	d above transfers to	the transferee an estate in	n fee simple.
)	Encumbrances (if	applicable)	1.	2.	3.
,	TRANSFEREE	T TS (\$713 LGA) TW		MITED (ACN 003 552 3	87)
)		(Sheriff)	TENANCY:		6-1-99
1)	Signed in my pres The Coo Bonds to was has the pla Name of W	enature of W	ransferor who is per Park of Ings / hy h ithers / h con of CK LETTERS)	the Real Property Act 190 sonally known to me Service A. C. 000 380	Signature of Transferor
	Signed in my pres	sence by the tr	ransferee who is per	sonally known to me.	(5. Longswork) Secretary
		sence by the tr		sonally known to me.	(5. Longswork) Secretary
	Si	gnature of W			(J. Long shor K / Secretary HOOR





Advance Legal Searchers Pty Ltd hereby certifies that the information contained in this document has been provided electronically by the Registrar General in accordance with Section 96B(2) of the Real Property Act.

Information provided through Tri-Search an approved LPINSW Information Broker

LAND AND PROPERTY INFORMATION NEW SOUTH WALES - TITLE SEARCH

FOLIO: 2/89526

_ - - - - -

SEARCH DATE TIME EDITION NO DATE

27/8/2014 2:43 PM 5 15/11/2005

LAND

LOT 2 IN DEPOSITED PLAN 89526

AT GRANVILLE

LOCAL GOVERNMENT AREA PARRAMATTA

PARISH OF ST JOHN COUNTY OF CUMBERLAND

TITLE DIAGRAM DP89526

FIRST SCHEDULE

BERACI PTY LIMITED

(T 5566624)

SECOND SCHEDULE (3 NOTIFICATIONS)

1 RESERVATIONS AND CONDITIONS IN THE CROWN GRANT(S)

2 AB913269 MORTGAGE TO NATIONAL AUSTRALIA BANK LIMITED

* 3 AI836216 CAVEAT BY JANPEC PTY LTD

NOTATIONS

UNREGISTERED DEALINGS: NIL





Advance Legal Searchers Pty Ltd hereby certifies that the information contained in this document has been provided electronically by the Registrar General.

Information provided through Tri-Search an approved LPINSW Information Broker

LAND AND PROPERTY INFORMATION NEW SOUTH WALES - HISTORICAL SEARCH

SEARCH DATE

27/8/2014 2:42PM

FOLIO: 2/89526

First Title(s): OLD SYSTEM

Prior Title(s): VOL 8426 FOL 208

Recorded	Number	Type of Instrument	C.T. Issue
27/4/1989	Y271457	DISCHARGE OF MORTGAGE	FOLIO CREATED EDITION 1
21/2/1991		AMENDMENT: VOL FOL INDEX	
25/11/1992	E928140	LEASE	EDITION 2
3/2/1999 3/2/1999	5566624 5566625	TRANSFER ~ MORTGAGE	EDITION 3
8/3/1999	5657202	DEPARTMENTAL DEALING	EDITION 4
15/11/2005 15/11/2005	AB913268 AB913269	DISCHARGE OF MORTGAGE MORTGAGE	EDITION 5
22/8/2014	AI836216	CAVEAT	

*** END OF SEARCH ***

EIS - Granville

PRINTED ON 27/8/2014





Advance Legal Searchers Pty Ltd hereby certifies that the information contained in this document has been provided electronically by the Registrar General in accordance with Section 96B(2) of the Real Property Act.

Information provided through Tri-Search an approved LPINSW Information Broker

LAND AND PROPERTY INFORMATION NEW SOUTH WALES - TITLE SEARCH _____

FOLIO: 1/79102

EDITION NO DATE

5 15/11/2005

LAND

LOT 1 IN DEPOSITED PLAN 79102 LOCAL GOVERNMENT AREA PARRAMATTA PARISH OF ST JOHN COUNTY OF CUMBERLAND TITLE DIAGRAM DP79102

FIRST SCHEDULE _____

BERACI PTY LIMITED

(T 5566624)

SECOND SCHEDULE (3 NOTIFICATIONS)

- RESERVATIONS AND CONDITIONS IN THE CROWN GRANT(S)
- 2 AB913269 MORTGAGE TO NATIONAL AUSTRALIA BANK LIMITED
- AI836216 CAVEAT BY JANPEC PTY LTD

NOTATIONS _____

UNREGISTERED DEALINGS: NIL





Advance Legal Searchers Pty Ltd hereby certifies that the information contained in this document has been provided electronically by the Registrar General in accordance with Section 96B(2) of the Real Property Act.

Information provided through Tri-Search an approved LPINSW Information Broker

LAND AND PROPERTY INFORMATION NEW SOUTH WALES - TITLE SEARCH

FOLIO: 1/79624

_ _ _ _ _

SEARCH DATE TIME EDITION NO DATE

27/8/2014 2:50 PM 4 15/11/2005

LAND

LOT 1 IN DEPOSITED PLAN 79624

AT GRANVILLE

LOCAL GOVERNMENT AREA PARRAMATTA

PARISH OF ST JOHN COUNTY OF CUMBERLAND

TITLE DIAGRAM DP79624

FIRST SCHEDULE

BERACI PTY LIMITED

(T 5566624)

SECOND SCHEDULE (3 NOTIFICATIONS)

1 RESERVATIONS AND CONDITIONS IN THE CROWN GRANT(S)

2 AB913269 MORTGAGE TO NATIONAL AUSTRALIA BANK LIMITED

* 3 AI836216 CAVEAT BY JANPEC PTY LTD

NOTATIONS

UNREGISTERED DEALINGS: NIL





Advance Legal Scarchers Pty Ltd hereby certifies that the information contained in this document has been provided electronically by the Registrar General in accordance with Section 96B(2) of the Real Property Act.

Information provided through Tri-Search an approved LPINSW Information Broker

LAND AND PROPERTY INFORMATION NEW SOUTH WALES - TITLE SEARCH

FOLIO: 1/89526

 SEARCH DATE
 TIME
 EDITION NO
 DATE

 27/8/2014
 3:08 PM
 8
 11/11/2010

LAND

LOT 1 IN DEPOSITED PLAN 89526

LOCAL GOVERNMENT AREA PARRAMATTA

PARISH OF ST JOHN COUNTY OF CUMBERLAND

TITLE DIAGRAM DP89526

FIRST SCHEDULE

BERACI PTY LIMITED

(T 8102159)

SECOND SCHEDULE (3 NOTIFICATIONS)

- 1 RESERVATIONS AND CONDITIONS IN THE CROWN GRANT(S)
- 2 AF871720 MORTGAGE TO NATIONAL AUSTRALIA BANK LIMITED
- * 3 AI836216 CAVEAT BY JANPEC PTY LTD

NOTATIONS

UNREGISTERED DEALINGS: NIL





Advance Legal Searchers Pty Ltd hereby certifies that the information contained in this document has been provided electronically by the Registrar General.

Information provided through Tri-Search an approved LPINSW Information Broker

LAND AND PROPERTY INFORMATION NEW SOUTH WALES - HISTORICAL SEARCH

SEARCH DATE

27/8/2014 3:07PM

FOLIO: 1/89526

_ _ _ _ _ _

First Title(s): SEE PRIOR TITLE(S)
Prior Title(s): VOL 8426 FOL 209

Recorded	Number	Type of Instrument	C.T. Issue
1/12/1988		TITLE AUTOMATION PROJECT	LOT RECORDED FOLIO NOT CREATED
6/6/1989		CONVERTED TO COMPUTER FOLIO	FOLIO CREATED CT NOT ISSUED
28/5/1991	Z615790	LEASE	EDITION 1
18/6/1991	Z702755	DISCHARGE OF MORTGAGE	EDITION 2
19/7/1994	U452230	LEASE	EDITION 3
19/2/1997	2848223	LEASE	EDITION 4
6/3/2000	6618840	LEASE	EDITION 5
9/11/2001 9/11/2001	8102159 8102160	TRANSFER ~~ MORTGAGE	EDITION 6
1/10/2009 1/10/2009	AF3130 AF3131	DISCHARGE OF MORTGAGE MORTGAGE	EDITION 7
11/11/2010 11/11/2010	AF871719 AF871720	DISCHARGE OF MORTGAGE MORTGAGE	EDITION 8
22/8/2014	AI836216	CAVEAT	

*** END OF SEARCH ***

EIS - Granville

PRINTED ON 27/8/2014





Advance Legal Searchers Pty Ltd hereby certifies that the information contained in this document has been provided electronically by the Registrar General in accordance with Section 96B(2) of the Real Property Act.

Information provided through Tri-Search an approved LPINSW Information Broker

LAND AND PROPERTY INFORMATION NEW SOUTH WALES - TITLE SEARCH

FOLIO: 1/81084

 SEARCH DATE
 TIME
 EDITION NO
 DATE

 27/8/2014
 2:55 PM
 3
 11/11/2010

LAND

. -- -

LOT 1 IN DEPOSITED PLAN 81084

LOCAL GOVERNMENT AREA PARRAMATTA

PARISH OF ST JOHN COUNTY OF CUMBERLAND

TITLE DIAGRAM DP81084

FIRST SCHEDULE

BERACI PTY LIMITED

(T 8102158)

SECOND SCHEDULE (3 NOTIFICATIONS)

- 1 RESERVATIONS AND CONDITIONS IN THE CROWN GRANT(S)
- 2 AF871685 MORTGAGE TO NATIONAL AUSTRALIA BANK LIMITED
- * 3 AI836216 CAVEAT BY JANPEC PTY LTD

NOTATIONS

UNREGISTERED DEALINGS: NIL





Advance Legal Searchers Pty Ltd hereby certifies that the information contained in this document has been provided electronically by the Registrar General.

Information provided through Tri-Search an approved LPINSW Information Broker

LAND AND PROPERTY INFORMATION NEW SOUTH WALES - HISTORICAL SEARCH

SEARCH DATE

27/8/2014 2:58PM

FOLIO: 1/81084

First Title(s): SEE PRIOR TITLE(S)
Prior Title(s): VOL 4484 FOL 215

Recorded	Number	Type of Instrument	C.T. Issue
19/12/1988		TITLE AUTOMATION PROJECT	LOT RECORDED FOLIO NOT CREATED
21/7/1993		CONVERTED TO COMPUTER FOLIO	FOLIO CREATED
9/11/2001	8102158	TRANSFER	
9/11/2001	8102160	MORTGAGE •	EDITION 1
1/10/2009	AF3130	DISCHARGE OF MORTGAGE	
1/10/2009	AF3131	MORTGAGE	EDITION 2
11/11/2010	AF871684	DISCHARGE OF MORTGAGE	
11/11/2010	AF871685	MORTGAGE	EDITION 3
22/8/2014	AI836216	CAVEAT	

*** END OF SEARCH ***

EIS - Granville

PRINTED ON 27/8/2014





Advance Legal Searchers Pty Ltd hereby certifies that the information contained in this document has been provided electronically by the Registrar General in accordance with Section 96B(2) of the Real Property Act.

Information provided through Tri-Search an approved LPINSW Information Broker

LAND AND PROPERTY INFORMATION NEW SOUTH WALES - TITLE SEARCH

FOLIO: A/160406

_ _ _ _ _ _

SEARCH DATE TIME EDITION NO DATE

27/8/2014 2:52 PM 4 11/11/2010

LAND

LOT A IN DEPOSITED PLAN 160406

LOCAL GOVERNMENT AREA PARRAMATTA

PARISH OF ST JOHN COUNTY OF CUMBERLAND
TITLE DIAGRAM DP160406

FIRST SCHEDULE

BERACI PTY LIMITED

(T 8741837)

SECOND SCHEDULE (4 NOTIFICATIONS)

- 1 RESERVATIONS AND CONDITIONS IN THE CROWN GRANT(S)
- 2 LIMITED TITLE. LIMITATION PURSUANT TO SECTION 28T(4) OF THE REAL PROPERTY ACT, 1900. THE BOUNDARIES OF THE LAND COMPRISED HEREIN HAVE NOT BEEN INVESTIGATED BY THE REGISTRAR GENERAL.
- 3 AF871701 MORTGAGE TO NATIONAL AUSTRALIA BANK LIMITED
- * 4 AI836216 CAVEAT BY JANPEC PTY LTD

NOTATIONS

UNREGISTERED DEALINGS: NIL

*** END OF SEARCH ***

PRINTED ON 27/8/2014





Advance Legal Searchers Pty Ltd hereby certifies that the information contained in this document has been provided electronically by the Registrar General.

Information provided through Tri-Search an approved LPINSW Information Broker

LAND AND PROPERTY INFORMATION NEW SOUTH WALES - HISTORICAL SEARCH

SEARCH DATE

27/8/2014 3:00PM

FOLIO: A/160406

. - - - -

First Title(s): OLD SYSTEM Prior Title(s): CA72256

Recorded	Number	Type of Instrument	C.T. Issue
7/10/1997	CA72256	CONVERSION ACTION	FOLIO CREATED EDITION 1
4/7/2002 4/7/2002 4/7/2002	8741836 8741837 8741838	DISCHARGE OF MORTGAGE TRANSFER MORTGAGE	EDITION 2
8/10/2009 8/10/2009	AF3111 AF3112	DISCHARGE OF MORTGAGE MORTGAGE	EDITION 3
11/11/2010 11/11/2010	AF871700 AF871701	DISCHARGE OF MORTGAGE MORTGAGE	EDITION 4
22/8/2014	AI836216	CAVEAT	





Advance Legal Searchers Pty Ltd hereby certifies that the information contained in this document has been provided electronically by the Registrar General in accordance with Section 96B(2) of the Real Property Act.

Information provided through Tri-Search an approved LPINSW Information Broker

LAND AND PROPERTY INFORMATION NEW SOUTH WALES - TITLE SEARCH

FOLIO: 58/869379

_ _ _ _ _

SEARCH DATE TIME EDITION NO DATE

27/8/2014 3:05 PM 3 15/11/2005

LAND

LOT 58 IN DEPOSITED PLAN 869379

AT GRANVILLE

LOCAL GOVERNMENT AREA PARRAMATTA

PARISH OF ST JOHN COUNTY OF CUMBERLAND

TITLE DIAGRAM DP869379

FIRST SCHEDULE

BERACI PTY LIMITED

(T 5566624)

SECOND SCHEDULE (5 NOTIFICATIONS)

- 1 RESERVATIONS AND CONDITIONS IN THE CROWN GRANT(S)
- QUALIFIED TITLE. CAUTION PURSUANT TO SECTION 28J OF THE REAL PROPERTY ACT, 1900. ENTERED 25.7.1997 BK3419 NO425
- 3 DP869379 RIGHT OF CARRIAGEWAY 3.515 WIDE AFFECTING THE PART(S) SHOWN SO BURDENED IN THE TITLE DIAGRAM
- 4 AB913269 MORTGAGE TO NATIONAL AUSTRALIA BANK LIMITED
- * 5 AI836216 CAVEAT BY JANPEC PTY LTD

NOTATIONS

UNREGISTERED DEALINGS: NIL

*** END OF SEARCH ***

EIS - Granville

PRINTED ON 27/8/2014





Advance Legal Searchers Pty Ltd hereby certifies that the information contained in this document has been provided electronically by the Registrar General.

Information provided through Tri-Search an approved LPINSW Information Broker

LAND AND PROPERTY INFORMATION NEW SOUTH WALES - HISTORICAL SEARCH

SEARCH DATE

27/8/2014 3:06PM

FOLIO: 58/869379

First Title(s): OLD SYSTEM Prior Title(s): CA59026

Recorded	Number	Type of Instrument	C.T. Issue
25/7/1997	CA59026	CONVERSION ACTION	FOLIO CREATED EDITION 1
3/2/1999 3/2/1999	5566624 5566625	TRANSFER ~ MORTGAGE	EDITION 2
15/11/2005 15/11/2005	AB913268 AB913269	DISCHARGE OF MORTGAGE MORTGAGE	EDITION 3
22/8/2014	AI836216	CAVEAT	

*** END OF SEARCH ***

EIS - Granville

PRINTED ON 27/8/2014



Land Administration & Management Property & Spatial Information

www.lands.nsw.gov.au

1Prince Albert Road Queens Square SYDNEY NSW 2000

GPO Box 15 SYDNEY NSW 2001

DX 17 SYDNEY

Environmental Investigation Services 39 Buffalo Road Gladesville NSW 2111

Attention: Tracey Nathan Your Ref: E18756FK

5th August 2004

Search Reference: 1086

Contact Person: Mr T J Lowell

Subject Land: Folio Identifiers: 1/615141, 1/504298, 2/89526, 1/79102, 1/79624, 1/89526,

1/81084, A/160406, and 58/863379.

Dear Ms Nathan,

I refer to your facsimile dated 7th July 2004 requesting a search as above.

Folio Identifier 1/615141

Folio Identifier 1/61:	5141		
Title Reference	Dealing No	Registered	Registered Proprietor
OLD SYSTEM			
LAND			
Primary			Mercantile Credits Limited
Application			-Applicant-
Limited			
55497			
Vol 12591			Mercantile Credits Limited
Fol 7			
Issued			
24-10-1974			
Vol 12591	P959252	24-11-1976	A.W.Booth (Equities) Pty Limited
Fol 7			
Vol 12591	R288045	28-6-1979	Corsari (Holdings) Pty Limited
Fol 7			



Title Reference	Dealing No	Registered	Registered Proprietor
OLD SYSTEM			
LAND			
Primary			Mercantile Credits Limited
Application			-Applicant-
55497			
Vol 12591			Mercantile Credits Limited
Fol 9			
Issued			
24-10-1974			
Vol 12591	P959252	P959252	A.W.Booth (Equities) Pty Limited
Fol 9			
Vol 12591	R288045	28-6-1979	Corsari (Holdings) Pty Limited
Fol 9			
Vol 12591			
Fol 7 & 9			
Vol 14946			Corsari (Holdings) Pty Limited
Fol 103			
Folio Identifier	5566623	3-2-1999	Beraci Pty Limited
1/615141			
to date			

Folio Identifier 1/504298

Title Reference	Dealing No	Registered	Registered Proprietor
OLD SYSTEM			
LAND			
Primary			Bonds Furnishings Pty Limited
Application			-applicant-
43186			
Vol 10086			Bonds Furnishings Pty Limited
Fol 121			
Issued			
10-9-1965			
Folio Identifier	5566624	3-2-1999	Beraci Pty Limited
1/504298			
to date			

Folio Identifier 2/89526

Title Reference	Dealing No	Registered	Registered Proprietor
OLD SYSTEM LAND			
Primary Application 39526			Julius Vilhelm Hansen -Applicant-
Vol 8266 Fol 179 Issued 27-7-1961			Julius Vilhelm Hansen -company director-
Title Reference	Dealing No	Registered	Registered Proprietor
Vol 8266	J176998	5-2-1963	Bonds Furnishings Pty Limited

Fol 179			
of part of Lot 14			
Section 2			
Vol 8426			Bonds Furnishings Pty Limited
Fol 208			
Folio Identifier	5566624	3-2-1999	Beraci Pty Limited
2/89526			
to date			

Folio Identifier 1/79102

rono identifiei 1/19	102		
Title Reference	Dealing No	Registered	Registered Proprietor
OLD SYSTEM			
LAND			
Primary			Norman Calder Malcolm
Application			-Applicant-
29102			
Vol 4849			Norman Calder Malcolm
Fol 156			-Commercial Traveler-
Vol 4862	C556908	23-7-1937	John Adam
Fol 144			-Inspector of Schools-
Vol 4862	C764730	14-3-1939	Edith Anderson
Fol 144			
Vol 4862	D616237	5-6-1947	Julius Vilhelm Hansen
Fol 144			-merchant-
Vol 4862	J176998	5-2-1963	Bonds Furnishings Pty Limited
Fol 144			
Vol 12396			Bonds Furnishings Pty Limited
Fol 159			
Folio Identifier	5566624	3-2-1999	Beraci Pty Limited
1/79102			
to date			

Folio Identifier 1/79624

Title Reference	Dealing No	Registered	Registered Proprietor
OLD SYSTEM LAND			
Primary			Mary Stell
Application 29624			-Applicant-
Vol 4369			Mary Stell
Fol 126			
Issued			
17-1-1930			
Vol 4369 Fol 126	B948843	14-3-1930	The Main Roads Board of New South Wales
Vol 4369	D228065	7-9-1943	The Commissioner for Main Roads
Fol 126			
Vol 4369	D672115	28-5-1947	John Alfred Witter
Fol 126			-textile waster merchant-
Vol 4369	F172459	1-3-1950	Eric William Patten
Fol 126			-electrical engineer-
1	1112437	1 3 1930	

Title Reference	Dealing No	Registered	Registered Proprietor
Vol 4369 Fol 126	K133814	27-10-1965	Laura May Patten
Vol 4369 Fol 126	K229014	28-1-1966	Bonds Furnishings Pty Limited
Vol 10252 Fol 2			Bonds Furnishings Pty Limited
Folio Identifier 1/79624 to date	5566624	3-2-1999	Beraci Pty Limited

Folio Identifier 1/89526

Tollo Idelitifici 1/89.		7	D id and Duranista
Title Reference	Dealing No	Registered	Registered Proprietor
OLD SYSTEM			
LAND			
Primary			Julius Vilheim Hansen
Application			-Applicant-
39526			
Vol 8266			Julius Vilheim Hansen
Fol 179			-company director-
Issued			
27-7-1961			
Vol 8426	P138303	10-2-1975	Trumpeter Pty Limited
Fol 209			
Folio Identifier	8102159	9-11-2001	Beraci Pty Limited
1/89526			
to date			

Folio Identifier 1/81084

Title Reference	Dealing No	Registered	Registered Proprietor
OLD SYSTEM			George Herbert Anderson
LAND			
Primary			George Herbert Anderson
Application			Applicant
No. 31084			-engineer-
Vol 4484			George Herbert Anderson
Fol 215			-engineer-
Issued			
25-5-1931			
Vol 4484	C372065	1-10-1935	James Alfred Thurston
Fol 215			-hairdresser-
Vol 4484	F742789	23-10-1952	Evelyn Purcell
Fol 215			&
			Ralph Erskine Coleman
			-solicitor-
Vol 4484	G209730	22-2-1956	Mary Elizabeth Davies
Fol 215			
Vol 4484	J68311	20-6-1962	Julhan Pty Limited
Fol 215			

Title Reference	Dealing No	Registered	Registered Proprietor
Folio Identifier 1/81084	8102158	9-11-2001	Beraci Pty Limited
to date			

Folio Identifier A/160406

Title Reference	Dealing No	Registered	Registered Proprietor
OLD SYSTEM LAND			
Conversion Application 72256		7-10-1997	
A/160406			Luis Fernando Misas & Bertha Ines Misas
Folio Identifier A/160406 to date	8741837	4-7-2002	Beraci Pty Limited

Folio Identifier 58/869379

Title Reference	Dealing No	Registered	Registered Proprietor
OLD SYSTEM LAND			
Conversion Application 59026		25-7-1997	
Folio Identifier 58/869379 to date	5566624	3-2-1999	Beraci Pty Limited

An invoice will be sent under separate cover.

Please quote the above search reference number in any correspondence.

Yours faithfully

Doug Walsham, Division Manager Titling & Registry Services



NSW EPA Information



Healthy Environment, Healthy Community, Healthy Business

Home > Contaminated land > Record of notices

Search results

Your search for: Name (site, occupier, owner, recipient): 171 to

189 Parramatta Road Granville

Text: Any

LGA: Parramatta City Council

did not find any records in our database.

If a site does not appear on the record it may still be affected by contamination. For example:

- Contamination may be present but the site has not been regulated by the EPA under the Contaminated Land Management Act 1997 or the Environmentally Hazardous Chemicals Act 1985.
- The EPA may be regulating contamination at the site through a licence review all sites or notice under the Protection of the Environment Operations Act 1007 or notice under the Protection of the Environment Operations Act 1997 (POEO Act).
- Contamination at the site may be being managed under the planning process.

Search Again Refine Search

Search TIP

To search for a specific site, search by LGA (local government area) and carefully

.. more search tips

16 September 2014

More information about particular sites may be available from:

- The POEO public register
- The appropriate planning authority: for example, on a planning certificate issued by the local council under section 149 of the Environmental Planning and Assessment Act.

See What's in the record and What's not in the record.

Connect

£06

We



Healthy Environment, Healthy Community, Healthy Business

<u>Home</u> > <u>Environment protection licences</u> > <u>POEO Public Register</u> > <u>Search for licences, applications and notices</u>

Search results

Your search for: General Search with the following criteria

Suburb - 171 to 189 Parramatta Road Granville

returned 0 result

Search Again

Connect

Feedback

Web support

Public consultation

Contact

Contact us Offices

Report pollution

Government

NSW Government jobs.nsw

About

Accessibility Disclaimer Privacy Copyright



7 November 2014 Ref: E27710KGlet

Attention: Richard Wykes

ADDENDUM TO STAGE 1 DESKTOP ENVIRONMENTAL SITE ASSESSMENT REPORT PROPOSED MIXED-USE DEVELOPMENT 171-189 PARRAMATTA ROAD, GRANVILLE, NSW 2142

1. Introduction:

This letter forms an addendum to the EIS report titled 'Catylis Properties Pty Ltd on Stage 1 Desktop Environmental Site Assessment for Proposed Mixed-Use Development at 171-189 Parramatta Road, Granville', Ref: E27710KGrpt, dated 18 September 2014, and should be read in conjunction with and attached to the above report.

EIS reviewed the s149 (2 and 5) planning certificates on 24 September 2014. Copies of the certificates are attached. Based on the review, the site is not deemed to be:

- significantly contaminated;
- subject to a management order;
- · subject of an approved voluntary management proposal;
- subject to an on-going management order under the provisions of the CLM Act 1997;
- subject to a Site Audit Statement (SAS);
- located within a Class 1 or 2 ASS risk area; and
- located in a heritage conservation area.

EIS reviewed the WorkCover records on 25 September 2014. A copy of the certificate is attached. The search did not identify any licences to store dangerous goods including underground fuel storage tanks (USTs) or above ground storage tanks (ASTs) at the site.

2. Conclusion:

The findings presented in this addendum do not alter the conclusions presented in the Stage 1 Desktop Environmental Site Assessment report.





3. <u>Limitations</u>

The findings presented in this letter are based on site conditions that existed at the time of the assessment and subsequent remediation. The conclusions are based on the investigation of conditions at specific locations, chosen to be as representative as possible under the given circumstances.

2

This letter has been prepared for the particular project described and no responsibility is accepted for the use of any part of this letter in any other context or for any other purpose. Copyright in this letter is the property of EIS. EIS has used a degree of care, skill and diligence normally exercised by consulting engineers in similar circumstances and locality. No other warranty expressed or implied is made or intended. Subject to payment of all fees due for the investigation, the client alone shall have a licence to use this letter.

Should you require any further information regarding the above please do not hesitate to contact the undersigned.

Yours faithfully

Para Bokalawela

Senior Environmental Engineer

Adrian Kingswell

Principal





WorkCover NSW
92-100 Donnison Street, Gosford, NSW 2250
Locked Bag 2906, Lisarow, NSW 2252
T 02 4321 5000 F 02 4325 4145
WorkCover Assistance Service 13 10 50
DX 731 Sydney workcover.nsw.gov.au

Our Ref: D14/116145 Your Ref: Para Bokalawela

22nd September 2014

Attention: Para Bokalawela Environmental Investigation Services 115 Wicks Road, MACQUARIE PARK NSW 2113

Dear Mr Para Bokalawela,

RE SITE: 171-189 Parramatta Road, Granville, NSW, 2142

I refer to your site search request received by WorkCover NSW on 9th September 2014 requesting information on licences to keep dangerous goods for the above site.

A search of the Stored Chemical Information Database (SCID) and the microfiche records held by WorkCover NSW has not located any records pertaining to the above mentioned premises.

If you have any further queries please contact the Dangerous Goods Licensing Team on (02) 4321 5500.

Yours Sincerely

M. M. Wad

Michelle Kidd

Customer Service Officer

Dangerous Goods Team



PLANNING CERTIFICATE

CERTIFICATE UNDER SECTION 149

Environmental Planning and Assessment Act, 1979 as amended

Environmental Investigation Services North Ryde PO Box 976 NORTH RYDE NSW 1670

Certificate No:

2014/4607

Fee:

\$133.00

Issue Date:

22 September 2014

Receipt No:

4231813

Applicant Ref:

E27710KG - GRANVILLE

DESCRIPTION OF LAND

Address:

187 Parramatta Road

GRANVILLE NSW 2142

Lot Details:

Lot 1 DP 615141

SECTION A

The following Environmental Planning Instrument to which this certificate relates applies to the land:

Parramatta Local Environmental Plan 2011

For the purpose of **Section 149(2)** it is advised that as the date of this certificate the abovementioned land is affected by the matters referred to as follows:



The land is zoned: B6 Enterprise Corridor PLEP2011

Issued pursuant to Section 149 of the Environmental Planning and Assessment Act, 1979.

NOTE: This table is an excerpt from Parramatta Local Environmental Plan 2011 and must be read in conjunction with and subject to the other provisions of that instrument, and in force at that date.

1 Objectives of zone

- To promote businesses along main roads and to encourage a mix of compatible uses.
- To provide a range of employment uses (including business, office, retail and light industrial uses).
- To maintain the economic strength of centres by limiting retailing activity.

2 Permitted without consent

Nil

3 Permitted with consent

Building identification signs; Bulky goods premises; Business identification signs; Business premises; Community facilities; Food andor motel accommodation; Kiosks; Landscaping material supplies; Light industries; Neighbourhood shops; Passenger transport facilities; Plant nurseries; Roads; Self-storage units; Timber yards; Vehicle sales or hire premises; Warehouse or distribution centres; Water recycling facilities; Any other development not specified in item 2 or 4

4 Prohibited

Agriculture; Air transport facilities; Airstrips; Animal boarding or training establishments; Amusement centres; Boat building and repair facilities; Boat launching ramps; Boat sheds; Camping grounds; Caravan parks; Cemeteries; Charter and tourism boating facilities; Correctional centres; Crematoria; Depots; Ecotourist facilities; Electricity generating works; Entertainment facilities; Exhibition homes; Exhibition villages; Extractive industries; Farm buildings; Forestry; Freight transport facilities; Function centres; Heavy industrial storage establishments; Helipads; Highway service centres; Home-based child care; Home businesses; Home industries; Home occupations; Home occupations (sex services); Industrial retail outlets; Industries; Information and education facilities; Jetties; Marinas; Mooring pens; Moorings: Mortuaries; Open cut mining: Port facilities: Recreation facilities (major); Research stations; Residential accommodation; Restricted premises; Retail premises; Rural industries; Sewerage systems; Sex services premises; Signage; Storage premises; Transport depots; Waste or resource management facilities; Water recreation structures; Water supply systems; Wharf or boating facilities

SECTION B

State Policies and Regional Environmental Plans

The land is affected by State Environmental Planning Policies and Regional Environmental Plans as detailed in Annexure "B1".



Draft Local Environmental Plan

The land is not affected by a Draft Local Environmental Plan which has been placed on Public Exhibition and has not yet been published.

Development Control Plan

The land is affected by Parramatta Development Control Plan 2011.

The Minister for Planning has issued directions that provisions of an EPI do not apply to certain Part 4 development where a concept plan has been approved under Part 3A.

Development Standards

The land is located within State Environmental Planning Policy (Urban Renewal) 2010.

Development Contribution Plan

The Parramatta Section 94A Development Contributions Plan applies to the land.

Heritage Item/Heritage Conservation Area

An item of environmental heritage is not situated on the land.

The land is not located in a heritage conservation area.

Road Widening

The land is not affected by road widening or road realignment under:

- (a) Division 2 of Part 3 of the Roads Act 1993.
- (b) Any Environmental Planning Instrument.
- (c) Any Resolution of Council.

Land Reservation Acquisition

The land is not affected by Land Reservation Acquisition in Parramatta Local Environmental Plan 2011.

Site Compatibility Certificate (Seniors Housing, Infrastructure and Affordable Rental Housing) At the date of issue of this certificate Council is not aware of any

- a. Site compatibility certificate (affordable rental housing),
- b. Site compatibility certificate (infrastructure),
- c. Site compatibility certificate (seniors housing)

in respect to the land issued pursuant to the Environmental Planning & Assessment Amendment (Site Compatibility Certificates) Regulation 2009 (NSW).

Contamination

The land is not affected by any of the matters contained in Clause 59(2) as amended in the Contaminated Land Management Act 1997 – as listed

- a. that the land to which the certificate relates is significantly contaminated land
- b. that the land to which the certificate relates is subject to a management order



- c. that the land to which the certificate relates is the subject of an approved voluntary management proposal
- d. that the land to which the certificate relates is subject to an ongoing maintenance order
- e. that the land to which the certificate relates is the subject of a site audit statement

Tree Preservation

The land is subject to Section 5.4 Preservation of Trees or Vegetation in Parramatta Development Control Plan 2011.

Council has not been notified of an order under the Trees (Disputes Between Neighbours) Act 2006 to carry out work in relation to a tree on the land.

Coastal Protection

The land is not affected by Section 38 or 39 of the Coastal Protection Act 1979.

Has an order been made under Part 4D of the Coastal Protection Act 1979 in relation to temporary coastal protection works (within the meaning of the Act) on the land (or on public land adjacent to that land)?

NO

Has Council been notified under section 55x of the Coastal Protection Act 1979 that temporary coastal protection works (within the meaning of the Act) have been placed on the land (or on public land adjacent to that land)?

NO

Has the owner (or any previous owner) of the land been consented in writing to the land being subject to annual charges under section 496B of the Local Government Act 1993 for coastal protection services that relate to existing coastal protection works (within the meaning of section 553B of that Act)?

Council Policy

Council has not adopted a policy to restrict the development of the land by reason of the likelihood of projected sea level rise (coastal protection), tidal inundation, subsidence or any other risk.

Council has adopted a policy covering the entire City of Parramatta to restrict development of any land by reason of the likelihood of flooding.

Mine Subsidence

The land is not affected by Section 15 of the Mine Subsidence Compensation Act 1961 proclaiming land to be a Mine Subsidence District.

Bushfire Land

The land is not bushfire prone land.



Threatened Species

The Director General with responsibility for the Threatened Species Conservation Act 1995 has not advised Council that the land includes or comprises a critical habitat.

State Environmental Planning Policy (Exempt and Complying Development Codes) 2008

This does not constitute a Complying Development Certificate under section 85 of the EP&A Act

This information only addresses matters raised in Clauses 1.17A (1) (c) to (e), (2), (3) and (4), 1.18 (1)(c3) and 1.19 of State Environmental Planning Policy (Exempt and Complying Development odes) 2008.

It is your responsibility to ensure that you comply with the general requirements of the State Environmental Planning Policy (Exempt and Complying Codes) 2008. Failure to comply with these provisions may mean that a Complying Development Certificate issued under the provisions of State Environmental Planning Policy (Exempt and Complying Codes) 2008 is invalid.

General Housing Code

Complying Development pursuant to the General Housing Code may be carried out on the land under Clause 1.17A (1) (c) to (e), (2), (3) and (4) and Clause 1.18 (1)(c3) of State Environmental Planning Policy (Exempt and Complying Development Codes) 2008.

Complying Development pursuant to the General Housing Code **may** be carried out on the land under **Clause 1.19** of State Environmental Planning Policy (Exempt and Complying Development Codes) 2008.

Rural Housing Code

Complying Development pursuant to the Rural Housing Code may be carried out on the land under Clause 1.17A (1) (c) to (e), (2), (3) and (4) and Clause 1.18 (1)(c3) of State Environmental Planning Policy (Exempt and Complying Development Codes) 2008.

Complying Development pursuant to the Rural Housing Code **may** be carried out on the land under **Clause 1.19** of State Environmental Planning Policy (Exempt and Complying Development Codes) 2008.

Housing Alterations Code

Complying Development pursuant to the Housing Alterations Code may be carried out on the land under Clause 1.17A (1) (c) to (e), (2), (3) and (4) and Clause 1.18 (1)(c3) of State Environmental Planning Policy (Exempt and Complying Development Codes) 2008.

Complying Development pursuant to the Housing Alterations Code **may** be carried out on the land under **Clause 1.19** of State Environmental Planning Policy (Exempt and Complying Development Codes) 2008.



General Development Code

Complying Development pursuant to the General Development Code may be carried out on the land under Clause 1.17A (1) (c) to (e), (2), (3) and (4) and Clause 1.18 (1) (c3) of State Environmental Planning Policy (Exempt and Complying Development Codes) 2008.

Complying Development pursuant to the General Development Code **may** be carried out on the land under **Clause 1.19** of State Environmental Planning Policy (Exempt and Complying Development Codes) 2008.

Demolition Code

Complying Development pursuant to the Demolition Code may be carried out on the land under Clause 1.17A (1) (c) to (e), (2), (3) and (4) and Clause 1.18 (1)(c3) of State Environmental Planning Policy (Exempt and Complying Development Codes) 2008.

Complying Development pursuant to the Demolition Code **may** be carried out on the land under **Clause 1.19** of State Environmental Planning Policy (Exempt and Complying Development Codes) 2008.

Commercial and Industrial (New Buildings and Additions) Code

Complying Development pursuant to the Commercial and Industrial (New Buildings and Additions) Code may be carried out on the land under Clause 1.17A (1) (c) to (e), (2), (3) and (4) and Clause 1.18 (1)(c3) of State Environmental Planning Policy (Exempt and Complying Development Codes) 2008.

Complying Development pursuant to the Commercial and Industrial (New Buildings and Additions) Code **may** be carried out on the land under **Clause 1.19** of State Environmental Planning Policy (Exempt and Complying Development Codes) 2008.

General Commercial and Industrial (Alterations) Code

Complying Development pursuant to the General Commercial and Industrial (Alterations) Code may be carried out on the land under Clause 1.17A (1) (c) to (e), (2), (3) and (4) and Clause 1.18 (1)(c3) of State Environmental Planning Policy (Exempt and Complying Development Codes) 2008.

Complying Development pursuant to the General Commercial and Industrial (Alterations) Code **may** be carried out on the land under **Clause 1.19** of State Environmental Planning Policy (Exempt and Complying Development Codes) 2008.

Subdivision Code

Complying Development pursuant to the Subdivision Code may be carried out on the land under Clause 1.17A (1) (c) to (e), (2), (3) and (4) and Clause 1.18 (1)(c3) of State Environmental Planning Policy (Exempt and Complying Development Codes) 2008.

Complying Development pursuant to the Subdivision Code **may** be carried out on the land under **Clause 1.19** of State Environmental Planning Policy (Exempt and Complying Development Codes) 2008.



Fire Safety Code

Complying Development pursuant to the Fire Safety Code may be carried out on the land under Clause 1.17A (1) (c) to (e), (2), (3) and (4) and Clause 1.18 (1)(c3) of State Environmental Planning Policy (Exempt and Complying Development Codes) 2008.

Complying Development pursuant to the Fire Safety Code **may** be carried out on the land under **Clause 1.19** of State Environmental Planning Policy (Exempt and Complying Development Codes) 2008.

SPECIAL NOTES

The land is identified as Class 4 on the Acid Sulfate Soils map. Refer to Clause 6.1 of Parramatta Local Environmental Plan 2011.

The land is identified as Class 5 on the Acid Sulfate Soils map. Refer to Clause 6.1 of Parramatta Local Environmental Plan 2011.

Applicants for Sections 149 Certificates are advised that Council does not hold sufficient information to fully detail the effect of any encumbrances on the title of the subject land. The information available to Council is provided on the basis that neither Council nor its servants hold out advice or warrant to you in any way its accuracy, nor shall Council or its servants, be liable for any negligence in the preparation of that information. Further information should be sought from relevant Statutory Departments.

SECTION C

The following additional information is issued under Section 149(5)

Pursuant to S149(5) the Council supplies information as set out below on the basis that the Council takes no responsibility for the accuracy of the information. The information if material should be independently checked by the applicant.

Aboriginal Heritage – low sensitivity – limited potential to contain items of Aboriginal heritage. Contact Council's Customer Service/Duty Planner (02) 9806 5050 for more information.

The land is considered by Council TO BE ABOVE the 1 in 100 year mainstream flood level.

This information is based on data available to the Council. It is provided on the basis that neither Council nor its servants hold out advice or warrant to you in any way its accuracy, nor shall the Council or its servants, be liable for any negligence in the preparation of that information.



ANNEXURE "B1"

Issued pursuant to Section 149 of the Environmental Planning and Assessment Act 1979. Note: The following information is supplied in respect of Section 149 and embodies the requirements of Department of Planning Circular No. A2 dated 17 March 1989 and the Ministerial Notification dated 15 December 1986.

STATE ENVIRONMENTAL PLANNING POLICY NO.1 - Development Standards

STATE ENVIRONMENTAL PLANNING POLICY NO.19 - Bushland in Urban Areas

STATE ENVIRONMENTAL PLANNING POLICY NO.21 - Caravan Parks

STATE ENVIRONMENTAL PLANNING POLICY NO.32 - Urban Consolidation (Redevelopment of Urban Land)

STATE ENVIRONMENTAL PLANNING POLICY NO.33 - Hazardous and Offensive Development

STATE ENVIRONMENTAL PLANNING POLICY NO.55 - Remediation of Land

STATE ENVIRONMENTAL PLANNING POLICY NO.64 - Advertising and Signage

STATE ENVIRONMENTAL PLANNING POLICY NO.65 – Design Quality of Residential Flat Development.

STATE ENVIRONMENTAL PLANNING POLICY NO.70 – Affordable Housing (Revised Schemes)

STATE ENVIRONMENTAL PLANNING POLICY – (Housing for Seniors or People with a Disability) 2004

STATE ENVIRONMENTAL PLANNING POLICY - (Building Sustainability Index: BASIX) 2004

STATE ENVIRONMENTAL PLANNING POLICY - (Major Development) 2005

STATE ENVIRONMENTAL PLANNING POLICY – (Mining, Petroleum Production and Extractive Industries) 2007

STATE ENVIRONMENTAL PLANNING POLICY - (Temporary Structures) 2007

STATE ENVIRONMENTAL PLANNING POLICY (Infrastructure) 2007

STATE ENVIRONMENTAL PLANNING POLICY (Exempt and Complying Development Codes) 2008

STATE ENVIRONMENTAL PLANNING POLICY (Affordable Rental Housing) 2009

SYDNEY REGIONAL ENVIRONMENTAL PLAN NO.9 (No.2) - Extractive Industries

SYDNEY REGIONAL ENVIRONMENTAL PLAN NO.24 - Homebush Bay Area

SYDNEY REGIONAL ENVIRONMENTAL PLAN - (Sydney Harbour Catchment) 2005



N.B. All enquiries as to the application of Draft, State and Regional Environmental Planning Policies should be directed to The Department of Planning and Infrastructure – 23-33 Bridge Street Sydney NSW 2000.

Greg Dyer Chief Executive Officer

per

dated 22 September 2014



PLANNING CERTIFICATE

CERTIFICATE UNDER SECTION 149

Environmental Planning and Assessment Act, 1979 as amended

Environmental Investigation Services PO Box 976
NORTH RYDE NSW 1670

Certificate No:

2014/4606

Fee:

\$133.00

Issue Date:

22 September 2014

Receipt No:

4231813

Applicant Ref:

E27710KG - GRANVILLE

DESCRIPTION OF LAND

Address:

181-185 Parramatta Road

GRANVILLE NSW 2142

Lot Details:

Lot 1 DP 504298, Lot 1 DP 79624, Lot 1 DP 79102, Lot 2 DP 89526

SECTION A

The following Environmental Planning Instrument to which this certificate relates applies to the land:

Parramatta Local Environmental Plan 2011

For the purpose of **Section 149(2)** it is advised that as the date of this certificate the abovementioned land is affected by the matters referred to as follows:



The land is zoned: B6 Enterprise Corridor PLEP2011

Issued pursuant to Section 149 of the Environmental Planning and Assessment Act, 1979.

NOTE: This table is an excerpt from Parramatta Local Environmental Plan 2011 and must be read in conjunction with and subject to the other provisions of that instrument, and in force at that date.

1 Objectives of zone

- To promote businesses along main roads and to encourage a mix of compatible uses.
- To provide a range of employment uses (including business, office, retail and light industrial uses).
- To maintain the economic strength of centres by limiting retailing activity.

2 Permitted without consent

Nil

3 Permitted with consent

Building identification signs; Bulky goods premises; Business identification signs; Business premises; Community facilities; Food andor motel accommodation; Kiosks; Landscaping material supplies; Light industries; Neighbourhood shops; Passenger transport facilities; Plant nurseries; Roads; Self-storage units; Timber yards; Vehicle sales or hire premises; Warehouse or distribution centres; Water recycling facilities; Any other development not specified in item 2 or 4

4 Prohibited

Agriculture; Air transport facilities; Airstrips; Animal boarding or training establishments; Amusement centres; Boat building and repair facilities; Boat launching ramps; Boat sheds; Camping grounds; Caravan parks; Cemeteries; Charter and tourism boating facilities; Correctional centres; Crematoria; Depots; Ecotourist facilities; Electricity generating works; Entertainment facilities; Exhibition homes; Exhibition villages; Extractive industries; Farm buildings; Forestry; Freight transport facilities; Function centres; Heavy industrial storage establishments: Helipads; Highway service centres; Home-based child care; Home businesses; Home industries; Home occupations; Home occupations (sex services); Industrial retail outlets; Industries; Information and education facilities; Jetties: Marinas; Mooring pens; Moorings; Mortuaries; Open cut mining; Port facilities; Recreation facilities (major); Research stations; Residential accommodation; Restricted premises; Retail premises; Rural industries; Sewerage systems; Sex services premises; Signage; Storage premises; Transport depots; Waste or resource management facilities; Water recreation structures; Water supply systems; Wharf or boating facilities

SECTION B

State Policies and Regional Environmental Plans

The land is affected by State Environmental Planning Policies and Regional Environmental Plans as detailed in Annexure "B1".



Draft Local Environmental Plan

The land is not affected by a Draft Local Environmental Plan which has been placed on Public Exhibition and has not yet been published.

Development Control Plan

The land is affected by Parramatta Development Control Plan 2011.

The Minister for Planning has issued directions that provisions of an EPI do not apply to certain Part 4 development where a concept plan has been approved under Part 3A.

Development Standards

The land is located within State Environmental Planning Policy (Urban Renewal) 2010.

Development Contribution Plan

The Parramatta Section 94A Development Contributions Plan applies to the land.

Heritage Item/Heritage Conservation Area

An item of environmental heritage is not situated on the land.

The land is not located in a heritage conservation area.

Road Widening

The land is not affected by road widening or road realignment under:

- (a) Division 2 of Part 3 of the Roads Act 1993.
- (b) Any Environmental Planning Instrument.
- (c) Any Resolution of Council.

Land Reservation Acquisition

The land is not affected by Land Reservation Acquisition in Parramatta Local Environmental Plan 2011.

Site Compatibility Certificate (Seniors Housing, Infrastructure and Affordable Rental Housing) At the date of issue of this certificate Council is not aware of any

- a. Site compatibility certificate (affordable rental housing),
- b. Site compatibility certificate (infrastructure).
- c. Site compatibility certificate (seniors housing)

in respect to the land issued pursuant to the Environmental Planning & Assessment Amendment (Site Compatibility Certificates) Regulation 2009 (NSW).

Contamination

The land is not affected by any of the matters contained in Clause 59(2) as amended in the Contaminated Land Management Act 1997 – as listed

- a. that the land to which the certificate relates is significantly contaminated land
- b. that the land to which the certificate relates is subject to a management order



- c. that the land to which the certificate relates is the subject of an approved voluntary management proposal
- d. that the land to which the certificate relates is subject to an ongoing maintenance order
- e. that the land to which the certificate relates is the subject of a site audit statement

Tree Preservation

The land is subject to Section 5.4 Preservation of Trees or Vegetation in Parramatta Development Control Plan 2011.

Council has not been notified of an order under the Trees (Disputes Between Neighbours) Act 2006 to carry out work in relation to a tree on the land.

Coastal Protection

The land is not affected by Section 38 or 39 of the Coastal Protection Act 1979.

Has an order been made under Part 4D of the Coastal Protection Act 1979 in relation to temporary coastal protection works (within the meaning of the Act) on the land (or on public land adjacent to that land)?

NO

Has Council been notified under section 55x of the Coastal Protection Act 1979 that temporary coastal protection works (within the meaning of the Act) have been placed on the land (or on public land adjacent to that land)?

NO

Has the owner (or any previous owner) of the land been consented in writing to the land being subject to annual charges under section 496B of the Local Government Act 1993 for coastal protection services that relate to existing coastal protection works (within the meaning of section 553B of that Act)?

NO

Council Policy

Council has not adopted a policy to restrict the development of the land by reason of the likelihood of projected sea level rise (coastal protection), tidal inundation, subsidence or any other risk.

Council has adopted a policy covering the entire City of Parramatta to restrict development of any land by reason of the likelihood of flooding.

Mine Subsidence

The land is not affected by Section 15 of the Mine Subsidence Compensation Act 1961 proclaiming land to be a Mine Subsidence District.

Bushfire Land

The land is not bushfire prone land.



Threatened Species

The Director General with responsibility for the Threatened Species Conservation Act 1995 has not advised Council that the land includes or comprises a critical habitat.

State Environmental Planning Policy (Exempt and Complying Development Codes) 2008

This does not constitute a Complying Development Certificate under section 85 of the EP&A Act

This information only addresses matters raised in Clauses 1.17A (1) (c) to (e), (2), (3) and (4), 1.18 (1)(c3) and 1.19 of State Environmental Planning Policy (Exempt and Complying Development odes) 2008.

It is your responsibility to ensure that you comply with the general requirements of the State Environmental Planning Policy (Exempt and Complying Codes) 2008. Failure to comply with these provisions may mean that a Complying Development Certificate issued under the provisions of State Environmental Planning Policy (Exempt and Complying Codes) 2008 is invalid.

General Housing Code

Complying Development pursuant to the General Housing Code may be carried out on the land under Clause 1.17A (1) (c) to (e), (2), (3) and (4) and Clause 1.18 (1)(c3) of State Environmental Planning Policy (Exempt and Complying Development Codes) 2008.

Complying Development pursuant to the General Housing Code **may** be carried out on the land under **Clause 1.19** of State Environmental Planning Policy (Exempt and Complying Development Codes) 2008.

Rural Housing Code

Complying Development pursuant to the Rural Housing Code may be carried out on the land under Clause 1.17A (1) (c) to (e), (2), (3) and (4) and Clause 1.18 (1)(c3) of State Environmental Planning Policy (Exempt and Complying Development Codes) 2008.

Complying Development pursuant to the Rural Housing Code **may** be carried out on the land under **Clause 1.19** of State Environmental Planning Policy (Exempt and Complying Development Codes) 2008.

Housing Alterations Code

Complying Development pursuant to the Housing Alterations Code may be carried out on the land under Clause 1.17A (1) (c) to (e), (2), (3) and (4) and Clause 1.18 (1)(c3) of State Environmental Planning Policy (Exempt and Complying Development Codes) 2008.

Complying Development pursuant to the Housing Alterations Code **may** be carried out on the land under **Clause 1.19** of State Environmental Planning Policy (Exempt and Complying Development Codes) 2008.



General Development Code

Complying Development pursuant to the General Development Code may be carried out on the land under Clause 1.17A (1) (c) to (e), (2), (3) and (4) and Clause 1.18 (1) (c3) of State Environmental Planning Policy (Exempt and Complying Development Codes) 2008.

Complying Development pursuant to the General Development Code **may** be carried out on the land under **Clause 1.19** of State Environmental Planning Policy (Exempt and Complying Development Codes) 2008.

Demolition Code

Complying Development pursuant to the Demolition Code may be carried out on the land under Clause 1.17A (1) (c) to (e), (2), (3) and (4) and Clause 1.18 (1)(c3) of State Environmental Planning Policy (Exempt and Complying Development Codes) 2008.

Complying Development pursuant to the Demolition Code **may** be carried out on the land under **Clause 1.19** of State Environmental Planning Policy (Exempt and Complying Development Codes) 2008.

Commercial and Industrial (New Buildings and Additions) Code

Complying Development pursuant to the Commercial and Industrial (New Buildings and Additions) Code may be carried out on the land under Clause 1.17A (1) (c) to (e), (2), (3) and (4) and Clause 1.18 (1)(c3) of State Environmental Planning Policy (Exempt and Complying Development Codes) 2008.

Complying Development pursuant to the Commercial and Industrial (New Buildings and Additions) Code **may** be carried out on the land under **Clause 1.19** of State Environmental Planning Policy (Exempt and Complying Development Codes) 2008.

General Commercial and Industrial (Alterations) Code

Complying Development pursuant to the General Commercial and Industrial (Alterations) Code may be carried out on the land under Clause 1.17A (1) (c) to (e), (2), (3) and (4) and Clause 1.18 (1)(c3) of State Environmental Planning Policy (Exempt and Complying Development Codes) 2008.

Complying Development pursuant to the General Commercial and Industrial (Alterations) Code **may** be carried out on the land under **Clause 1.19** of State Environmental Planning Policy (Exempt and Complying Development Codes) 2008.

Subdivision Code

Complying Development pursuant to the Subdivision Code may be carried out on the land under Clause 1.17A (1) (c) to (e), (2), (3) and (4) and Clause 1.18 (1)(c3) of State Environmental Planning Policy (Exempt and Complying Development Codes) 2008.

Complying Development pursuant to the Subdivision Code **may** be carried out on the land under **Clause 1.19** of State Environmental Planning Policy (Exempt and Complying Development Codes) 2008.



Fire Safety Code

Complying Development pursuant to the Fire Safety Code may be carried out on the land under Clause 1.17A (1) (c) to (e), (2), (3) and (4) and Clause 1.18 (1)(c3) of State Environmental Planning Policy (Exempt and Complying Development Codes) 2008.

Complying Development pursuant to the Fire Safety Code **may** be carried out on the land under **Clause 1.19** of State Environmental Planning Policy (Exempt and Complying Development Codes) 2008.

SPECIAL NOTES

The land is identified as Class 4 on the Acid Sulfate Soils map. Refer to Clause 6.1 of Parramatta Local Environmental Plan 2011.

The land is identified as Class 5 on the Acid Sulfate Soils map. Refer to Clause 6.1 of Parramatta Local Environmental Plan 2011.

Applicants for Sections 149 Certificates are advised that Council does not hold sufficient information to fully detail the effect of any encumbrances on the title of the subject land. The information available to Council is provided on the basis that neither Council nor its servants hold out advice or warrant to you in any way its accuracy, nor shall Council or its servants, be liable for any negligence in the preparation of that information. Further information should be sought from relevant Statutory Departments.

SECTION C

The following additional information is issued under Section 149(5)

Pursuant to S149(5) the Council supplies information as set out below on the basis that the Council takes no responsibility for the accuracy of the information. The information if material should be independently checked by the applicant.

Aboriginal Heritage – low sensitivity – limited potential to contain items of Aboriginal heritage. Contact Council's Customer Service/Duty Planner (02) 9806 5050 for more information.

The land is considered by Council TO BE ABOVE the 1 in 100 year mainstream flood level.

This information is based on data available to the Council. It is provided on the basis that neither Council nor its servants hold out advice or warrant to you in any way its accuracy, nor shall the Council or its servants, be liable for any negligence in the preparation of that information.



ANNEXURE "B1"

Issued pursuant to Section 149 of the Environmental Planning and Assessment Act 1979. Note: The following information is supplied in respect of Section 149 and embodies the requirements of Department of Planning Circular No. A2 dated 17 March 1989 and the Ministerial Notification dated 15 December 1986.

STATE ENVIRONMENTAL PLANNING POLICY NO.1 - Development Standards

STATE ENVIRONMENTAL PLANNING POLICY NO.19 - Bushland in Urban Areas

STATE ENVIRONMENTAL PLANNING POLICY NO.21 - Caravan Parks

STATE ENVIRONMENTAL PLANNING POLICY NO.32 - Urban Consolidation (Redevelopment of Urban Land)

STATE ENVIRONMENTAL PLANNING POLICY NO.33 - Hazardous and Offensive Development

STATE ENVIRONMENTAL PLANNING POLICY NO.55 - Remediation of Land

STATE ENVIRONMENTAL PLANNING POLICY NO.64 - Advertising and Signage

STATE ENVIRONMENTAL PLANNING POLICY NO.65 – Design Quality of Residential Flat Development.

STATE ENVIRONMENTAL PLANNING POLICY NO.70 – Affordable Housing (Revised Schemes)

STATE ENVIRONMENTAL PLANNING POLICY – (Housing for Seniors or People with a Disability) 2004

STATE ENVIRONMENTAL PLANNING POLICY - (Building Sustainability Index: BASIX) 2004

STATE ENVIRONMENTAL PLANNING POLICY - (Major Development) 2005

STATE ENVIRONMENTAL PLANNING POLICY – (Mining, Petroleum Production and Extractive Industries) 2007

STATE ENVIRONMENTAL PLANNING POLICY - (Temporary Structures) 2007

STATE ENVIRONMENTAL PLANNING POLICY (Infrastructure) 2007

STATE ENVIRONMENTAL PLANNING POLICY (Exempt and Complying Development Codes) 2008

STATE ENVIRONMENTAL PLANNING POLICY (Affordable Rental Housing) 2009

SYDNEY REGIONAL ENVIRONMENTAL PLAN NO.9 (No.2) - Extractive Industries

SYDNEY REGIONAL ENVIRONMENTAL PLAN NO.24 - Homebush Bay Area

SYDNEY REGIONAL ENVIRONMENTAL PLAN - (Sydney Harbour Catchment) 2005



N.B. All enquiries as to the application of Draft, State and Regional Environmental Planning Policies should be directed to The Department of Planning and Infrastructure – 23-33 Bridge Street Sydney NSW 2000.

Greg Dyer Chief Executive Officer

per

dated 22 September 2014



PLANNING CERTIFICATE

CERTIFICATE UNDER SECTION 149

Environmental Planning and Assessment Act, 1979 as amended

Environmental Investigation Services PO Box 976 NORTH RYDE NSW 1670

Certificate No:

2014/4608

Fee:

\$133.00

Issue Date:

22 September 2014

Receipt No:

4231813

Applicant Ref:

E27710KG - GRANVILE

DESCRIPTION OF LAND

Address:

60 Victoria Street

GRANVILLE NSW 2142

Lot Details:

Lot A DP 160406

SECTION A

The following Environmental Planning Instrument to which this certificate relates applies to the land:

Parramatta Local Environmental Plan 2011

For the purpose of **Section 149(2)** it is advised that as the date of this certificate the abovementioned land is affected by the matters referred to as follows:



The land is zoned: R3 Medium Density Residential PLEP2011

Issued pursuant to Section 149 of the Environmental Planning and Assessment Act, 1979.

NOTE: This table is an excerpt from Parramatta Local Environmental Plan 2011 and must be read in conjunction with and subject to the other provisions of that instrument, and in force at that date.

1 Objectives of zone

- To provide for the housing needs of the community within a medium density residential environment.
- To provide a variety of housing types within a medium density residential environment.
- To enable other land uses that provide facilities or services to meet the day to day needs of residents.
- To provide opportunities for people to carry out a reasonable range of activities from their homes if such activities will not adversely affect the amenity of the neighbourhood.
- To allow for a range of community facilities to be provided to serve the needs of residents, workers and visitors in residential neighbourhoods.

2 Permitted without consent

Home occupations

3 Permitted with consent

Attached dwellings; Bed and breakfast accommodation; Boarding houses; Building identification signs; Business identification signs; Child care centres; Community facilities; Dual occupancies; Dwelling houses; Educational establishments; Emergency services facilities; Environmental facilities; Environmental protection works; Exhibition homes; Flood mitigation works; Group homes; Home-based child care; Home businesses; Hostels; Information and education facilities; Multi dwelling housing; Neighbourhood shops; Places of public worship; Public administration buildings; Recreation areas; Recreation facilities (indoor); Recreation facilities (outdoor); Respite day care centres; Roads; Semi-detached dwellings; Seniors housing; Water recycling facilities

4 Prohibited

Any development not specified in item 2 or 3

SECTION B

State Policies and Regional Environmental Plans

The land is affected by State Environmental Planning Policies and Regional Environmental Plans as detailed in Annexure "B1".

Draft Local Environmental Plan

The land is not affected by a Draft Local Environmental Plan which has been placed on Public Exhibition and has not yet been published.

Development Control Plan

The land is affected by Parramatta Development Control Plan 2011.



The Minister for Planning has issued directions that provisions of an EPI do not apply to certain Part 4 development where a concept plan has been approved under Part 3A.

Development Standards

The land is affected by a minimum lot size of 600 square metres on the Minimum Lot Size for Dual Occupancy map of Parramatta Local Environmental Plan 2011.

The land is affected by a minimum lot size of 550 square metres on the Minimum Lot Size map of Parramatta Local Environmental Plan 2011.

The land is located within State Environmental Planning Policy (Urban Renewal) 2010.

Development Contribution Plan

The Parramatta Section 94A Development Contributions Plan applies to the land.

Heritage Item/Heritage Conservation Area

An item of environmental heritage is not situated on the land.

The land is not located in a heritage conservation area.

Road Widening

The land is not affected by road widening or road realignment under:

- (a) Division 2 of Part 3 of the Roads Act 1993.
- (b) Any Environmental Planning Instrument.
- (c) Any Resolution of Council.

Land Reservation Acquisition

The land is not affected by Land Reservation Acquisition in Parramatta Local Environmental Plan 2011.

Site Compatibility Certificate (Seniors Housing, Infrastructure and Affordable Rental Housing) At the date of issue of this certificate Council is not aware of any

- a. Site compatibility certificate (affordable rental housing),
- b. Site compatibility certificate (infrastructure).
- c. Site compatibility certificate (seniors housing)

in respect to the land issued pursuant to the Environmental Planning & Assessment Amendment (Site Compatibility Certificates) Regulation 2009 (NSW).

Contamination

The land is not affected by any of the matters contained in Clause 59(2) as amended in the Contaminated Land Management Act 1997 – as listed

- a. that the land to which the certificate relates is significantly contaminated land
- b. that the land to which the certificate relates is subject to a management order
- c. that the land to which the certificate relates is the subject of an approved voluntary management proposal



- d. that the land to which the certificate relates is subject to an ongoing maintenance order
- e. that the land to which the certificate relates is the subject of a site audit statement

Tree Preservation

The land is subject to Section 5.4 Preservation of Trees or Vegetation in Parramatta Development Control Plan 2011.

Council has not been notified of an order under the Trees (Disputes Between Neighbours) Act 2006 to carry out work in relation to a tree on the land.

Coastal Protection

The land is not affected by Section 38 or 39 of the Coastal Protection Act 1979.

Has an order been made under Part 4D of the Coastal Protection Act 1979 in relation to temporary coastal protection works (within the meaning of the Act) on the land (or on public land adjacent to that land)?

Has Council been notified under section 55x of the Coastal Protection Act 1979 that temporary coastal protection works (within the meaning of the Act) have been placed on the land (or on public land adjacent to that land)?

NO

Has the owner (or any previous owner) of the land been consented in writing to the land being subject to annual charges under section 496B of the Local Government Act 1993 for coastal protection services that relate to existing coastal protection works (within the meaning of section 553B of that Act)?

NO

Council Policy

Council has not adopted a policy to restrict the development of the land by reason of the likelihood of projected sea level rise (coastal protection), tidal inundation, subsidence or any other risk.

Council has adopted a policy covering the entire City of Parramatta to restrict development of any land by reason of the likelihood of flooding.

Mine Subsidence

The land is not affected by Section 15 of the Mine Subsidence Compensation Act 1961 proclaiming land to be a Mine Subsidence District.

Bushfire Land

The land is not bushfire prone land.

Threatened Species

The Director General with responsibility for the Threatened Species Conservation Act 1995 has not advised Council that the land includes or comprises a critical habitat.



State Environmental Planning Policy (Exempt and Complying Development Codes) 2008

This does not constitute a Complying Development Certificate under section 85 of the EP&A Act

This information only addresses matters raised in Clauses 1.17A (1) (c) to (e), (2), (3) and (4), 1.18 (1)(c3) and 1.19 of State Environmental Planning Policy (Exempt and Complying Development odes) 2008.

It is your responsibility to ensure that you comply with the general requirements of the State Environmental Planning Policy (Exempt and Complying Codes) 2008. Failure to comply with these provisions may mean that a Complying Development Certificate issued under the provisions of State Environmental Planning Policy (Exempt and Complying Codes) 2008 is invalid.

General Housing Code

Complying Development pursuant to the General Housing Code may be carried out on the land under Clause 1.17A (1) (c) to (e), (2), (3) and (4) and Clause 1.18 (1)(c3) of State Environmental Planning Policy (Exempt and Complying Development Codes) 2008.

Complying Development pursuant to the General Housing Code **may** be carried out on the land under **Clause 1.19** of State Environmental Planning Policy (Exempt and Complying Development Codes) 2008.

Rural Housing Code

Complying Development pursuant to the Rural Housing Code may be carried out on the land under Clause 1.17A (1) (c) to (e), (2), (3) and (4) and Clause 1.18 (1)(c3) of State Environmental Planning Policy (Exempt and Complying Development Codes) 2008.

Complying Development pursuant to the Rural Housing Code **may** be carried out on the land under **Clause 1.19** of State Environmental Planning Policy (Exempt and Complying Development Codes) 2008.

Housing Alterations Code

Complying Development pursuant to the Housing Alterations Code may be carried out on the land under Clause 1.17A (1) (c) to (e), (2), (3) and (4) and Clause 1.18 (1)(c3) of State Environmental Planning Policy (Exempt and Complying Development Codes) 2008.

Complying Development pursuant to the Housing Alterations Code **may** be carried out on the land under **Clause 1.19** of State Environmental Planning Policy (Exempt and Complying Development Codes) 2008.

General Development Code

Complying Development pursuant to the General Development Code may be carried out on the land under Clause 1.17A (1) (c) to (e), (2), (3) and (4) and Clause 1.18



(1) (c3) of State Environmental Planning Policy (Exempt and Complying Development Codes) 2008.

Complying Development pursuant to the General Development Code **may** be carried out on the land under **Clause 1.19** of State Environmental Planning Policy (Exempt and Complying Development Codes) 2008.

Demolition Code

Complying Development pursuant to the Demolition Code may be carried out on the land under Clause 1.17A (1) (c) to (e), (2), (3) and (4) and Clause 1.18 (1)(c3) of State Environmental Planning Policy (Exempt and Complying Development Codes) 2008.

Complying Development pursuant to the Demolition Code **may** be carried out on the land under **Clause 1.19** of State Environmental Planning Policy (Exempt and Complying Development Codes) 2008.

Commercial and Industrial (New Buildings and Additions) Code

Complying Development pursuant to the Commercial and Industrial (New Buildings and Additions) Code may be carried out on the land under Clause 1.17A (1) (c) to (e), (2), (3) and (4) and Clause 1.18 (1)(c3) of State Environmental Planning Policy (Exempt and Complying Development Codes) 2008.

Complying Development pursuant to the Commercial and Industrial (New Buildings and Additions) Code **may** be carried out on the land under **Clause 1.19** of State Environmental Planning Policy (Exempt and Complying Development Codes) 2008.

General Commercial and Industrial (Alterations) Code

Complying Development pursuant to the General Commercial and Industrial (Alterations) Code may be carried out on the land under Clause 1.17A (1) (c) to (e), (2), (3) and (4) and Clause 1.18 (1)(c3) of State Environmental Planning Policy (Exempt and Complying Development Codes) 2008.

Complying Development pursuant to the General Commercial and Industrial (Alterations) Code **may** be carried out on the land under **Clause 1.19** of State Environmental Planning Policy (Exempt and Complying Development Codes) 2008.

Subdivision Code

Complying Development pursuant to the Subdivision Code may be carried out on the land under Clause 1.17A (1) (c) to (e), (2), (3) and (4) and Clause 1.18 (1)(c3) of State Environmental Planning Policy (Exempt and Complying Development Codes) 2008.

Complying Development pursuant to the Subdivision Code **may** be carried out on the land under **Clause 1.19** of State Environmental Planning Policy (Exempt and Complying Development Codes) 2008.

Fire Safety Code

Complying Development pursuant to the Fire Safety Code may be carried out on the land under Clause 1.17A (1) (c) to (e), (2), (3) and (4) and Clause 1.18 (1)(c3) of



State Environmental Planning Policy (Exempt and Complying Development Codes) 2008.

Complying Development pursuant to the Fire Safety Code **may** be carried out on the land under **Clause 1.19** of State Environmental Planning Policy (Exempt and Complying Development Codes) 2008.

SPECIAL NOTES

The land is identified as Class 4 on the Acid Sulfate Soils map. Refer to Clause 6.1 of Parramatta Local Environmental Plan 2011.

Applicants for Sections 149 Certificates are advised that Council does not hold sufficient information to fully detail the effect of any encumbrances on the title of the subject land. The information available to Council is provided on the basis that neither Council nor its servants hold out advice or warrant to you in any way its accuracy, nor shall Council or its servants, be liable for any negligence in the preparation of that information. Further information should be sought from relevant Statutory Departments.

SECTION C

The following additional information is issued under Section 149(5)

Pursuant to S149(5) the Council supplies information as set out below on the basis that the Council takes no responsibility for the accuracy of the information. The information if material should be independently checked by the applicant.

Aboriginal Heritage – low sensitivity – limited potential to contain items of Aboriginal heritage. Contact Council's Customer Service/Duty Planner (02) 9806 5050 for more information.

The land is considered by Council TO BE ABOVE the 1 in 100 year mainstream flood level.

This information is based on data available to the Council. It is provided on the basis that neither Council nor its servants hold out advice or warrant to you in any way its accuracy, nor shall the Council or its servants, be liable for any negligence in the preparation of that information.

ANNEXURE "B1"

Issued pursuant to Section 149 of the Environmental Planning and Assessment Act 1979. Note:The following information is supplied in respect of Section 149 and embodies the requirements of Department of Planning Circular No. A2 dated 17 March 1989 and the Ministerial Notification dated 15 December 1986.

STATE ENVIRONMENTAL PLANNING POLICY NO.1 - Development Standards

STATE ENVIRONMENTAL PLANNING POLICY NO.19 - Bushland in Urban Areas



STATE ENVIRONMENTAL PLANNING POLICY NO.21 - Caravan Parks

STATE ENVIRONMENTAL PLANNING POLICY NO.32 - Urban Consolidation (Redevelopment of Urban Land)

STATE ENVIRONMENTAL PLANNING POLICY NO.33 - Hazardous and Offensive Development

STATE ENVIRONMENTAL PLANNING POLICY NO.55 - Remediation of Land

STATE ENVIRONMENTAL PLANNING POLICY NO.64 - Advertising and Signage

STATE ENVIRONMENTAL PLANNING POLICY NO.65 – Design Quality of Residential Flat Development.

STATE ENVIRONMENTAL PLANNING POLICY NO.70 – Affordable Housing (Revised Schemes)

STATE ENVIRONMENTAL PLANNING POLICY – (Housing for Seniors or People with a Disability) 2004

STATE ENVIRONMENTAL PLANNING POLICY - (Building Sustainability Index: BASIX) 2004

STATE ENVIRONMENTAL PLANNING POLICY - (Major Development) 2005

STATE ENVIRONMENTAL PLANNING POLICY – (Mining, Petroleum Production and Extractive Industries) 2007

STATE ENVIRONMENTAL PLANNING POLICY - (Temporary Structures) 2007

STATE ENVIRONMENTAL PLANNING POLICY (Infrastructure) 2007

STATE ENVIRONMENTAL PLANNING POLICY (Exempt and Complying Development Codes) 2008

STATE ENVIRONMENTAL PLANNING POLICY (Affordable Rental Housing) 2009

SYDNEY REGIONAL ENVIRONMENTAL PLAN NO.9 (No.2) - Extractive Industries

SYDNEY REGIONAL ENVIRONMENTAL PLAN NO.24 - Homebush Bay Area

SYDNEY REGIONAL ENVIRONMENTAL PLAN - (Sydney Harbour Catchment) 2005

N.B. All enquiries as to the application of Draft, State and Regional Environmental Planning Policies should be directed to The Department of Planning and Infrastructure – 23-33 Bridge Street Sydney NSW 2000.

Greg Dyer Chief Executive Officer

per

dated 22 September 2014



PLANNING CERTIFICATE

CERTIFICATE UNDER SECTION 149

Environmental Planning and Assessment Act, 1979 as amended

Environmental Investigation Services PO Box 976 NORTH RYDE NSW 1670

Certificate No:

2014/4609

Fee:

\$133.00

Issue Date:

22 September 2014

Receipt No:

4231813

Applicant Ref:

E27710KG - GRANVILLE

DESCRIPTION OF LAND

Address:

58 Victoria Street

GRANVILLE NSW 2142

Lot Details:

Lot 58 DP 869379

SECTION A

The following Environmental Planning Instrument to which this certificate relates applies to the land:

Parramatta Local Environmental Plan 2011

For the purpose of **Section 149(2)** it is advised that as the date of this certificate the abovementioned land is affected by the matters referred to as follows:



The land is zoned: R3 Medium Density Residential PLEP2011

Issued pursuant to Section 149 of the Environmental Planning and Assessment Act, 1979.

NOTE: This table is an excerpt from Parramatta Local Environmental Plan 2011 and must be read in conjunction with and subject to the other provisions of that instrument, and in force at that date.

1 Objectives of zone

- To provide for the housing needs of the community within a medium density residential environment.
- To provide a variety of housing types within a medium density residential environment.
- To enable other land uses that provide facilities or services to meet the day to day needs of residents.
- To provide opportunities for people to carry out a reasonable range of activities from their homes if such activities will not adversely affect the amenity of the neighbourhood.
- To allow for a range of community facilities to be provided to serve the needs of residents, workers and visitors in residential neighbourhoods.

2 Permitted without consent

Home occupations

3 Permitted with consent

Attached dwellings; Bed and breakfast accommodation; Boarding houses; Building identification signs; Business identification signs; Child care centres; Community facilities; Dual occupancies; Dwelling houses; Educational establishments; Emergency services facilities; Environmental facilities; Environmental protection works; Exhibition homes; Flood mitigation works; Group homes; Home-based child care; Home businesses; Hostels; Information and education facilities; Multi dwelling housing; Neighbourhood shops; Places of public worship; Public administration buildings; Recreation areas; Recreation facilities (indoor); Recreation facilities (outdoor); Respite day care centres; Roads; Semi-detached dwellings; Seniors housing; Water recycling facilities

4 Prohibited

Any development not specified in item 2 or 3

SECTION B

State Policies and Regional Environmental Plans

The land is affected by State Environmental Planning Policies and Regional Environmental Plans as detailed in Annexure "B1".

Draft Local Environmental Plan

The land is not affected by a Draft Local Environmental Plan which has been placed on Public Exhibition and has not yet been published.

Development Control Plan

The land is affected by Parramatta Development Control Plan 2011.



The Minister for Planning has issued directions that provisions of an EPI do not apply to certain Part 4 development where a concept plan has been approved under Part 3A.

Development Standards

The land is affected by a minimum lot size of 600 square metres on the Minimum Lot Size for Dual Occupancy map of Parramatta Local Environmental Plan 2011.

The land is affected by a minimum lot size of 550 square metres on the Minimum Lot Size map of Parramatta Local Environmental Plan 2011.

The land is located within State Environmental Planning Policy (Urban Renewal) 2010.

Development Contribution Plan

The Parramatta Section 94A Development Contributions Plan applies to the land.

Heritage Item/Heritage Conservation Area

An item of environmental heritage is not situated on the land.

The land is not located in a heritage conservation area.

Road Widening

The land is not affected by road widening or road realignment under:

- (a) Division 2 of Part 3 of the Roads Act 1993.
- (b) Any Environmental Planning Instrument.
- (c) Any Resolution of Council.

Land Reservation Acquisition

The land is not affected by Land Reservation Acquisition in Parramatta Local Environmental Plan 2011.

Site Compatibility Certificate (Seniors Housing, Infrastructure and Affordable Rental Housing) At the date of issue of this certificate Council is not aware of any

- a. Site compatibility certificate (affordable rental housing),
- b. Site compatibility certificate (infrastructure).
- c. Site compatibility certificate (seniors housing)

in respect to the land issued pursuant to the Environmental Planning & Assessment Amendment (Site Compatibility Certificates) Regulation 2009 (NSW).

Contamination

The land is not affected by any of the matters contained in Clause 59(2) as amended in the Contaminated Land Management Act 1997 – as listed

- a. that the land to which the certificate relates is significantly contaminated land
- b. that the land to which the certificate relates is subject to a management order
- c. that the land to which the certificate relates is the subject of an approved voluntary management proposal



- d. that the land to which the certificate relates is subject to an ongoing maintenance order
- e. that the land to which the certificate relates is the subject of a site audit statement

Tree Preservation

The land is subject to Section 5.4 Preservation of Trees or Vegetation in Parramatta Development Control Plan 2011.

Council has not been notified of an order under the Trees (Disputes Between Neighbours) Act 2006 to carry out work in relation to a tree on the land.

Coastal Protection

The land is not affected by Section 38 or 39 of the Coastal Protection Act 1979.

Has an order been made under Part 4D of the Coastal Protection Act 1979 in relation to temporary coastal protection works (within the meaning of the Act) on the land (or on public land adjacent to that land)?

Has Council been notified under section 55x of the Coastal Protection Act 1979 that temporary coastal protection works (within the meaning of the Act) have been placed on the land (or on public land adjacent to that land)?

NO

Has the owner (or any previous owner) of the land been consented in writing to the land being subject to annual charges under section 496B of the Local Government Act 1993 for coastal protection services that relate to existing coastal protection works (within the meaning of section 553B of that Act)?

NO

Council Policy

Council has not adopted a policy to restrict the development of the land by reason of the likelihood of projected sea level rise (coastal protection), tidal inundation, subsidence or any other risk.

Council has adopted a policy covering the entire City of Parramatta to restrict development of any land by reason of the likelihood of flooding.

Mine Subsidence

The land is not affected by Section 15 of the Mine Subsidence Compensation Act 1961 proclaiming land to be a Mine Subsidence District.

Bushfire Land

The land is not bushfire prone land.

Threatened Species

The Director General with responsibility for the Threatened Species Conservation Act 1995 has not advised Council that the land includes or comprises a critical habitat.



State Environmental Planning Policy (Exempt and Complying Development Codes) 2008

This does not constitute a Complying Development Certificate under section 85 of the EP&A Act

This information only addresses matters raised in Clauses 1.17A (1) (c) to (e), (2), (3) and (4), 1.18 (1)(c3) and 1.19 of State Environmental Planning Policy (Exempt and Complying Development odes) 2008.

It is your responsibility to ensure that you comply with the general requirements of the State Environmental Planning Policy (Exempt and Complying Codes) 2008. Failure to comply with these provisions may mean that a Complying Development Certificate issued under the provisions of State Environmental Planning Policy (Exempt and Complying Codes) 2008 is invalid.

General Housing Code

Complying Development pursuant to the General Housing Code may be carried out on the land under Clause 1.17A (1) (c) to (e), (2), (3) and (4) and Clause 1.18 (1)(c3) of State Environmental Planning Policy (Exempt and Complying Development Codes) 2008.

Complying Development pursuant to the General Housing Code **may** be carried out on the land under **Clause 1.19** of State Environmental Planning Policy (Exempt and Complying Development Codes) 2008.

Rural Housing Code

Complying Development pursuant to the Rural Housing Code may be carried out on the land under Clause 1.17A (1) (c) to (e), (2), (3) and (4) and Clause 1.18 (1)(c3) of State Environmental Planning Policy (Exempt and Complying Development Codes) 2008.

Complying Development pursuant to the Rural Housing Code **may** be carried out on the land under **Clause 1.19** of State Environmental Planning Policy (Exempt and Complying Development Codes) 2008.

Housing Alterations Code

Complying Development pursuant to the Housing Alterations Code may be carried out on the land under Clause 1.17A (1) (c) to (e), (2), (3) and (4) and Clause 1.18 (1)(c3) of State Environmental Planning Policy (Exempt and Complying Development Codes) 2008.

Complying Development pursuant to the Housing Alterations Code **may** be carried out on the land under **Clause 1.19** of State Environmental Planning Policy (Exempt and Complying Development Codes) 2008.

General Development Code

Complying Development pursuant to the General Development Code may be carried out on the land under Clause 1.17A (1) (c) to (e), (2), (3) and (4) and Clause 1.18



(1) (c3) of State Environmental Planning Policy (Exempt and Complying Development Codes) 2008.

Complying Development pursuant to the General Development Code **may** be carried out on the land under **Clause 1.19** of State Environmental Planning Policy (Exempt and Complying Development Codes) 2008.

Demolition Code

Complying Development pursuant to the Demolition Code may be carried out on the land under Clause 1.17A (1) (c) to (e), (2), (3) and (4) and Clause 1.18 (1)(c3) of State Environmental Planning Policy (Exempt and Complying Development Codes) 2008.

Complying Development pursuant to the Demolition Code **may** be carried out on the land under **Clause 1.19** of State Environmental Planning Policy (Exempt and Complying Development Codes) 2008.

Commercial and Industrial (New Buildings and Additions) Code

Complying Development pursuant to the Commercial and Industrial (New Buildings and Additions) Code may be carried out on the land under Clause 1.17A (1) (c) to (e), (2), (3) and (4) and Clause 1.18 (1)(c3) of State Environmental Planning Policy (Exempt and Complying Development Codes) 2008.

Complying Development pursuant to the Commercial and Industrial (New Buildings and Additions) Code **may** be carried out on the land under **Clause 1.19** of State Environmental Planning Policy (Exempt and Complying Development Codes) 2008.

General Commercial and Industrial (Alterations) Code

Complying Development pursuant to the General Commercial and Industrial (Alterations) Code may be carried out on the land under Clause 1.17A (1) (c) to (e), (2), (3) and (4) and Clause 1.18 (1)(c3) of State Environmental Planning Policy (Exempt and Complying Development Codes) 2008.

Complying Development pursuant to the General Commercial and Industrial (Alterations) Code **may** be carried out on the land under **Clause 1.19** of State Environmental Planning Policy (Exempt and Complying Development Codes) 2008.

Subdivision Code

Complying Development pursuant to the Subdivision Code may be carried out on the land under Clause 1.17A (1) (c) to (e), (2), (3) and (4) and Clause 1.18 (1)(c3) of State Environmental Planning Policy (Exempt and Complying Development Codes) 2008.

Complying Development pursuant to the Subdivision Code **may** be carried out on the land under **Clause 1.19** of State Environmental Planning Policy (Exempt and Complying Development Codes) 2008.

Fire Safety Code

Complying Development pursuant to the Fire Safety Code may be carried out on the land under Clause 1.17A (1) (c) to (e), (2), (3) and (4) and Clause 1.18 (1)(c3) of



State Environmental Planning Policy (Exempt and Complying Development Codes) 2008.

Complying Development pursuant to the Fire Safety Code **may** be carried out on the land under **Clause 1.19** of State Environmental Planning Policy (Exempt and Complying Development Codes) 2008.

SPECIAL NOTES

The land is identified as Class 4 on the Acid Sulfate Soils map. Refer to Clause 6.1 of Parramatta Local Environmental Plan 2011.

Applicants for Sections 149 Certificates are advised that Council does not hold sufficient information to fully detail the effect of any encumbrances on the title of the subject land. The information available to Council is provided on the basis that neither Council nor its servants hold out advice or warrant to you in any way its accuracy, nor shall Council or its servants, be liable for any negligence in the preparation of that information. Further information should be sought from relevant Statutory Departments.

SECTION C

The following additional information is issued under Section 149(5)

Pursuant to S149(5) the Council supplies information as set out below on the basis that the Council takes no responsibility for the accuracy of the information. The information if material should be independently checked by the applicant.

Aboriginal Heritage – low sensitivity – limited potential to contain items of Aboriginal heritage. Contact Council's Customer Service/Duty Planner (02) 9806 5050 for more information.

The land is considered by Council TO BE ABOVE the 1 in 100 year mainstream flood level.

This information is based on data available to the Council. It is provided on the basis that neither Council nor its servants hold out advice or warrant to you in any way its accuracy, nor shall the Council or its servants, be liable for any negligence in the preparation of that information.

ANNEXURE "B1"

Issued pursuant to Section 149 of the Environmental Planning and Assessment Act 1979. Note: The following information is supplied in respect of Section 149 and embodies the requirements of Department of Planning Circular No. A2 dated 17 March 1989 and the Ministerial Notification dated 15 December 1986.

STATE ENVIRONMENTAL PLANNING POLICY NO.1 - Development Standards

STATE ENVIRONMENTAL PLANNING POLICY NO.19 - Bushland in Urban Areas

STATE ENVIRONMENTAL PLANNING POLICY NO.21 - Caravan Parks



STATE ENVIRONMENTAL PLANNING POLICY NO.32 - Urban Consolidation (Redevelopment of Urban Land)

STATE ENVIRONMENTAL PLANNING POLICY NO.33 - Hazardous and Offensive Development

STATE ENVIRONMENTAL PLANNING POLICY NO.55 - Remediation of Land

STATE ENVIRONMENTAL PLANNING POLICY NO.64 - Advertising and Signage

STATE ENVIRONMENTAL PLANNING POLICY NO.65 – Design Quality of Residential Flat Development.

STATE ENVIRONMENTAL PLANNING POLICY NO.70 – Affordable Housing (Revised Schemes)

STATE ENVIRONMENTAL PLANNING POLICY – (Housing for Seniors or People with a Disability) 2004

STATE ENVIRONMENTAL PLANNING POLICY - (Building Sustainability Index: BASIX) 2004

STATE ENVIRONMENTAL PLANNING POLICY - (Major Development) 2005

STATE ENVIRONMENTAL PLANNING POLICY – (Mining, Petroleum Production and Extractive Industries) 2007

STATE ENVIRONMENTAL PLANNING POLICY - (Temporary Structures) 2007

STATE ENVIRONMENTAL PLANNING POLICY (Infrastructure) 2007

STATE ENVIRONMENTAL PLANNING POLICY (Exempt and Complying Development Codes) 2008

STATE ENVIRONMENTAL PLANNING POLICY (Affordable Rental Housing) 2009

SYDNEY REGIONAL ENVIRONMENTAL PLAN NO.9 (No.2) - Extractive Industries

SYDNEY REGIONAL ENVIRONMENTAL PLAN NO.24 - Homebush Bay Area

SYDNEY REGIONAL ENVIRONMENTAL PLAN - (Sydney Harbour Catchment) 2005

N.B. All enquiries as to the application of Draft, State and Regional Environmental Planning Policies should be directed to The Department of Planning and Infrastructure – 23-33 Bridge Street Sydney NSW 2000.

Greg Dyer Chief Executive Officer

per

dated 22 September 2014



PLANNING CERTIFICATE

CERTIFICATE UNDER SECTION 149

Environmental Planning and Assessment Act, 1979 as amended

Environmental Investigation Services North Ryde PO Box 976 NORTH RYDE NSW 1670

Certificate No:

2014/4610

Fee:

\$133.00

Issue Date:

22 September 2014

Receipt No:

4231813

Applicant Ref:

E27710KG - GRANVILLE

DESCRIPTION OF LAND

Address:

173 Parramatta Road

GRANVILLE NSW 2142

Lot Details:

Lot 1 DP 89526

SECTION A

The following Environmental Planning Instrument to which this certificate relates applies to the land:

Parramatta Local Environmental Plan 2011

For the purpose of **Section 149(2)** it is advised that as the date of this certificate the abovementioned land is affected by the matters referred to as follows:



The land is zoned: B6 Enterprise Corridor PLEP2011

Issued pursuant to Section 149 of the Environmental Planning and Assessment Act, 1979.

NOTE: This table is an excerpt from Parramatta Local Environmental Plan 2011 and must be read in conjunction with and subject to the other provisions of that instrument, and in force at that date.

1 Objectives of zone

- To promote businesses along main roads and to encourage a mix of compatible uses.
- To provide a range of employment uses (including business, office, retail and light industrial uses).
- To maintain the economic strength of centres by limiting retailing activity.

2 Permitted without consent

Nil

3 Permitted with consent

Building identification signs; Bulky goods premises; Business identification signs; Business premises; Community facilities; Food andor motel accommodation; Kiosks; Landscaping material supplies; Light industries; Neighbourhood shops; Passenger transport facilities; Plant nurseries; Roads; Self-storage units; Timber yards; Vehicle sales or hire premises; Warehouse or distribution centres; Water recycling facilities; Any other development not specified in item 2 or 4

4 Prohibited

Agriculture; Air transport facilities; Airstrips; Animal boarding or training establishments; Amusement centres; Boat building and repair facilities; Boat launching ramps; Boat sheds; Camping grounds; Caravan parks; Cemeteries; Charter and tourism boating facilities; Correctional centres; Crematoria; Depots; Ecotourist facilities; Electricity generating works; Entertainment facilities; Exhibition homes; Exhibition villages; Extractive industries; Farm buildings; Forestry; Freight transport facilities; Function centres; Heavy industrial storage establishments; Helipads; Highway service centres; Home-based child care; Home businesses; Home industries; Home occupations; Home occupations (sex services); Industrial retail outlets; Industries; Information and education facilities; Jetties; Marinas; Mooring pens; Moorings; Mortuaries; Open cut mining; Port facilities; Recreation facilities (major); Research stations; Residential accommodation; Restricted premises; Retail premises; Rural industries; Sewerage systems; Sex services premises; Signage; Storage premises; Transport depots; Waste or resource management facilities; Water recreation structures; Water supply systems; Wharf or boating facilities

SECTION B

State Policies and Regional Environmental Plans

The land is affected by State Environmental Planning Policies and Regional Environmental Plans as detailed in Annexure "B1".



Draft Local Environmental Plan

The land is not affected by a Draft Local Environmental Plan which has been placed on Public Exhibition and has not yet been published.

Development Control Plan

The land is affected by Parramatta Development Control Plan 2011.

The Minister for Planning has issued directions that provisions of an EPI do not apply to certain Part 4 development where a concept plan has been approved under Part 3A.

Development Standards

The land is located within State Environmental Planning Policy (Urban Renewal) 2010.

Development Contribution Plan

The Parramatta Section 94A Development Contributions Plan applies to the land.

Heritage Item/Heritage Conservation Area

An item of environmental heritage is not situated on the land.

The land is not located in a heritage conservation area.

Road Widening

The land is not affected by road widening or road realignment under:

- (a) Division 2 of Part 3 of the Roads Act 1993.
- (b) Any Environmental Planning Instrument.
- (c) Any Resolution of Council.

Land Reservation Acquisition

The land is not affected by Land Reservation Acquisition in Parramatta Local Environmental Plan 2011.

Site Compatibility Certificate (Seniors Housing, Infrastructure and Affordable Rental Housing) At the date of issue of this certificate Council is not aware of any

- a. Site compatibility certificate (affordable rental housing).
- b. Site compatibility certificate (infrastructure),
- c. Site compatibility certificate (seniors housing)

in respect to the land issued pursuant to the Environmental Planning & Assessment Amendment (Site Compatibility Certificates) Regulation 2009 (NSW).

Contamination

The land is not affected by any of the matters contained in Clause 59(2) as amended in the Contaminated Land Management Act 1997 – as listed

- a. that the land to which the certificate relates is significantly contaminated land
- b. that the land to which the certificate relates is subject to a management order



- c. that the land to which the certificate relates is the subject of an approved voluntary management proposal
- d. that the land to which the certificate relates is subject to an ongoing maintenance order
- e. that the land to which the certificate relates is the subject of a site audit statement

Tree Preservation

The land is subject to Section 5.4 Preservation of Trees or Vegetation in Parramatta Development Control Plan 2011.

Council has not been notified of an order under the Trees (Disputes Between Neighbours) Act 2006 to carry out work in relation to a tree on the land.

Coastal Protection

The land is not affected by Section 38 or 39 of the Coastal Protection Act 1979.

Has an order been made under Part 4D of the Coastal Protection Act 1979 in relation to temporary coastal protection works (within the meaning of the Act) on the land (or on public land adjacent to that land)?

NO

Has Council been notified under section 55x of the Coastal Protection Act 1979 that temporary coastal protection works (within the meaning of the Act) have been placed on the land (or on public land adjacent to that land)?

NO

Has the owner (or any previous owner) of the land been consented in writing to the land being subject to annual charges under section 496B of the Local Government Act 1993 for coastal protection services that relate to existing coastal protection works (within the meaning of section 553B of that Act)?

NO

Council Policy

Council has not adopted a policy to restrict the development of the land by reason of the likelihood of projected sea level rise (coastal protection), tidal inundation, subsidence or any other risk.

Council has adopted a policy covering the entire City of Parramatta to restrict development of any land by reason of the likelihood of flooding.

Mine Subsidence

The land is not affected by Section 15 of the Mine Subsidence Compensation Act 1961 proclaiming land to be a Mine Subsidence District.

Bushfire Land

The land is not bushfire prone land.



Threatened Species

The Director General with responsibility for the Threatened Species Conservation Act 1995 has not advised Council that the land includes or comprises a critical habitat.

State Environmental Planning Policy (Exempt and Complying Development Codes) 2008

This does not constitute a Complying Development Certificate under section 85 of the EP&A Act

This information only addresses matters raised in Clauses 1.17A (1) (c) to (e), (2), (3) and (4), 1.18 (1)(c3) and 1.19 of State Environmental Planning Policy (Exempt and Complying Development odes) 2008.

It is your responsibility to ensure that you comply with the general requirements of the State Environmental Planning Policy (Exempt and Complying Codes) 2008. Failure to comply with these provisions may mean that a Complying Development Certificate issued under the provisions of State Environmental Planning Policy (Exempt and Complying Codes) 2008 is invalid.

General Housing Code

Complying Development pursuant to the General Housing Code may be carried out on the land under Clause 1.17A (1) (c) to (e), (2), (3) and (4) and Clause 1.18 (1)(c3) of State Environmental Planning Policy (Exempt and Complying Development Codes) 2008.

Complying Development pursuant to the General Housing Code **may** be carried out on the land under **Clause 1.19** of State Environmental Planning Policy (Exempt and Complying Development Codes) 2008.

Rural Housing Code

Complying Development pursuant to the Rural Housing Code may be carried out on the land under Clause 1.17A (1) (c) to (e), (2), (3) and (4) and Clause 1.18 (1)(c3) of State Environmental Planning Policy (Exempt and Complying Development Codes) 2008.

Complying Development pursuant to the Rural Housing Code **may** be carried out on the land under **Clause 1.19** of State Environmental Planning Policy (Exempt and Complying Development Codes) 2008.

Housing Alterations Code

Complying Development pursuant to the Housing Alterations Code may be carried out on the land under Clause 1.17A (1) (c) to (e), (2), (3) and (4) and Clause 1.18 (1)(c3) of State Environmental Planning Policy (Exempt and Complying Development Codes) 2008.

Complying Development pursuant to the Housing Alterations Code **may** be carried out on the land under **Clause 1.19** of State Environmental Planning Policy (Exempt and Complying Development Codes) 2008.



General Development Code

Complying Development pursuant to the General Development Code may be carried out on the land under Clause 1.17A (1) (c) to (e), (2), (3) and (4) and Clause 1.18 (1) (c3) of State Environmental Planning Policy (Exempt and Complying Development Codes) 2008.

Complying Development pursuant to the General Development Code **may** be carried out on the land under **Clause 1.19** of State Environmental Planning Policy (Exempt and Complying Development Codes) 2008.

Demolition Code

Complying Development pursuant to the Demolition Code may be carried out on the land under Clause 1.17A (1) (c) to (e), (2), (3) and (4) and Clause 1.18 (1)(c3) of State Environmental Planning Policy (Exempt and Complying Development Codes) 2008.

Complying Development pursuant to the Demolition Code **may** be carried out on the land under **Clause 1.19** of State Environmental Planning Policy (Exempt and Complying Development Codes) 2008.

Commercial and Industrial (New Buildings and Additions) Code

Complying Development pursuant to the Commercial and Industrial (New Buildings and Additions) Code may be carried out on the land under Clause 1.17A (1) (c) to (e), (2), (3) and (4) and Clause 1.18 (1)(c3) of State Environmental Planning Policy (Exempt and Complying Development Codes) 2008.

Complying Development pursuant to the Commercial and Industrial (New Buildings and Additions) Code **may** be carried out on the land under **Clause 1.19** of State Environmental Planning Policy (Exempt and Complying Development Codes) 2008.

General Commercial and Industrial (Alterations) Code

Complying Development pursuant to the General Commercial and Industrial (Alterations) Code may be carried out on the land under Clause 1.17A (1) (c) to (e), (2), (3) and (4) and Clause 1.18 (1)(c3) of State Environmental Planning Policy (Exempt and Complying Development Codes) 2008.

Complying Development pursuant to the General Commercial and Industrial (Alterations) Code **may** be carried out on the land under **Clause 1.19** of State Environmental Planning Policy (Exempt and Complying Development Codes) 2008.

Subdivision Code

Complying Development pursuant to the Subdivision Code may be carried out on the land under Clause 1.17A (1) (c) to (e), (2), (3) and (4) and Clause 1.18 (1)(c3) of State Environmental Planning Policy (Exempt and Complying Development Codes) 2008.

Complying Development pursuant to the Subdivision Code **may** be carried out on the land under **Clause 1.19** of State Environmental Planning Policy (Exempt and Complying Development Codes) 2008.



Fire Safety Code

Complying Development pursuant to the Fire Safety Code may be carried out on the land under Clause 1.17A (1) (c) to (e), (2), (3) and (4) and Clause 1.18 (1)(c3) of State Environmental Planning Policy (Exempt and Complying Development Codes) 2008.

Complying Development pursuant to the Fire Safety Code **may** be carried out on the land under **Clause 1.19** of State Environmental Planning Policy (Exempt and Complying Development Codes) 2008.

SPECIAL NOTES

The land is identified as Class 4 on the Acid Sulfate Soils map. Refer to Clause 6.1 of Parramatta Local Environmental Plan 2011.

The land is identified as Class 5 on the Acid Sulfate Soils map. Refer to Clause 6.1 of Parramatta Local Environmental Plan 2011.

Applicants for Sections 149 Certificates are advised that Council does not hold sufficient information to fully detail the effect of any encumbrances on the title of the subject land. The information available to Council is provided on the basis that neither Council nor its servants hold out advice or warrant to you in any way its accuracy, nor shall Council or its servants, be liable for any negligence in the preparation of that information. Further information should be sought from relevant Statutory Departments.

SECTION C

The following additional information is issued under Section 149(5)

Pursuant to S149(5) the Council supplies information as set out below on the basis that the Council takes no responsibility for the accuracy of the information. The information if material should be independently checked by the applicant.

Aboriginal Heritage – low sensitivity – limited potential to contain items of Aboriginal heritage. Contact Council's Customer Service/Duty Planner (02) 9806 5050 for more information.

The land is considered by Council TO BE ABOVE the 1 in 100 year mainstream flood level.

This information is based on data available to the Council. It is provided on the basis that neither Council nor its servants hold out advice or warrant to you in any way its accuracy, nor shall the Council or its servants, be liable for any negligence in the preparation of that information.



ANNEXURE "B1"

Issued pursuant to Section 149 of the Environmental Planning and Assessment Act 1979. Note: The following information is supplied in respect of Section 149 and embodies the requirements of Department of Planning Circular No. A2 dated 17 March 1989 and the Ministerial Notification dated 15 December 1986.

STATE ENVIRONMENTAL PLANNING POLICY NO.1 - Development Standards

STATE ENVIRONMENTAL PLANNING POLICY NO.19 - Bushland in Urban Areas

STATE ENVIRONMENTAL PLANNING POLICY NO.21 - Caravan Parks

STATE ENVIRONMENTAL PLANNING POLICY NO.32 - Urban Consolidation (Redevelopment of Urban Land)

STATE ENVIRONMENTAL PLANNING POLICY NO.33 - Hazardous and Offensive Development

STATE ENVIRONMENTAL PLANNING POLICY NO.55 - Remediation of Land

STATE ENVIRONMENTAL PLANNING POLICY NO.64 - Advertising and Signage

STATE ENVIRONMENTAL PLANNING POLICY NO.65 – Design Quality of Residential Flat Development.

STATE ENVIRONMENTAL PLANNING POLICY NO.70 – Affordable Housing (Revised Schemes)

STATE ENVIRONMENTAL PLANNING POLICY – (Housing for Seniors or People with a Disability) 2004

STATE ENVIRONMENTAL PLANNING POLICY - (Building Sustainability Index: BASIX) 2004

STATE ENVIRONMENTAL PLANNING POLICY - (Major Development) 2005

STATE ENVIRONMENTAL PLANNING POLICY – (Mining, Petroleum Production and Extractive Industries) 2007

STATE ENVIRONMENTAL PLANNING POLICY - (Temporary Structures) 2007

STATE ENVIRONMENTAL PLANNING POLICY (Infrastructure) 2007

STATE ENVIRONMENTAL PLANNING POLICY (Exempt and Complying Development Codes) 2008

STATE ENVIRONMENTAL PLANNING POLICY (Affordable Rental Housing) 2009

SYDNEY REGIONAL ENVIRONMENTAL PLAN NO.9 (No.2) - Extractive Industries

SYDNEY REGIONAL ENVIRONMENTAL PLAN NO.24 - Homebush Bay Area

SYDNEY REGIONAL ENVIRONMENTAL PLAN - (Sydney Harbour Catchment) 2005



N.B. All enquiries as to the application of Draft, State and Regional Environmental Planning Policies should be directed to The Department of Planning and Infrastructure – 23-33 Bridge Street Sydney NSW 2000.

Greg Dyer Chief Executive Officer

per

dated 22 September 2014